



BOOK of ABSTRACTS

2nd International Conference



Under the official patronage of the President of the National Atomic Energy Agency







GOLD SPONSOR:





SILVER SPONSOR:



SPONSORS:



ORGANIZING COMMITTEE

Institute of Nuclear Physics PAN, POLAND Krzysztof KOZAK – chairman Jadwiga MAZUR – co-chairman, scientific secretary Dominik GRZĄDZIEL Mariusz MROCZEK

SCIENTIFIC COMMITTEE:

Maciej BUDZANOWSKI	Institute of Nuclear Physics PAN (IFJ PAN), POLAND
Fernando P. CARVALHO	University of Lisbon (IST), PORTUGAL
Jing CHEN	Radiation Protection Bureau, Health Canada, CANADA
Werner HOFMANN	University of Salzburg, AUSTRIA
Karol HOLY	Comenius University, SLOVAKIA
Geraldine IELSCH	Institut de Radioprotection et de Sûreté Nucléaire (IRSN), FRANCE
Mirosław JANIK	National Institute of Radiological Sciences (NIRS), JAPAN
Tibor KOVACS	University of Panonnia, HUNGARY
Krzysztof KOZAK	Institute of Nuclear Physics PAN (IFJ PAN), POLAND
Beata KOZŁOWSKA	University of Silesia, POLAND
Jadwiga MAZUR	Institute of Nuclear Physics PAN (IFJ PAN), POLAND
Luis S. Quindós PONCELA	University of Cantabria, SPAIN
Tadeusz PRZYLIBSKI	Wroclaw University of Technology, POLAND
Vanja RADOLIČ	University of Osijek, CROATIA
Rakesh C. RAMOLA	H.N.B. Garhwal University, INDIA
Shinji TOKONAMI	Hirosaki University, JAPAN
Janja VAUPOTIČ	Jožef Stefan Institute, SLOVENIA
Małgorzata WYSOCKA	Central Mining Institute (GIG), POLAND
Michael ZHUKOVSKY	Institute of Industrial Ecology, RUSSIA
Weihai ZHUO	Fudan University, CHINA
Zora S. ZUNIČ	Vinča Institute of Nuclear Sciences, SERBIA

<u>Book of abstracts edited by:</u> Jadwiga Mazur (IFJ PAN, Poland) Krzysztof Kozak(IFJ PAN, Poland)

Foreword

The Henryk Niewodniczanski Institute of Nuclear Physics, Polish Academy of Sciences has been organizing since 2000 the serial conferences, traditionally called **RADON IN THE ENVIRONMENT**. In 2000 and 2005 there were national conferences. This is the second international meeting; the previous one took place in Zakopane, Poland (2009). Research on radon and its progeny has been conducted all over the world for many years. Last year the new European Union Council Directive 2013/59/Euratom was launched that lays down Basic Safety Standards (EU BSS) for protection against the dangers arising from exposure to ionizing radiation. Under the new Directive radon takes on particular significance. Thus, we hope that our conference will be a helpful scientific meeting for all participants.

However, we also hope that we will find time and nice places in Krakow to meet together and establish not only radon cooperation but also new friendships.

> Jadwiga Mazur, Krzysztof Kozak on behalf of Organizers

ORAL PRESENTATIONS

THE RADON LEVELS IN ISTRIAN PENINSULA

Vanja Radolić, Igor Miklavčić, Marina Poje, Denis Stanić, Matko Mužević, Ivana Krpan, Branko Vuković

Department of Physics, University of Osijek, Osijek, Croatia

E-mail: vanja@fizika.unios.hr

Long-term indoor radon measurements performed by LR-115 track etched detectors in Croatian homes during 2003/2004 showed the arithmetic means of radon concentrations in Istria County were slightly higher (76 Bq/m³) than in houses at national levels (68 Bq/m³) [1]. The detectors were randomly distributed depending on population density and many of these detectors were exposed in houses in the cities at the coast. Because of the geological structure of Istrian peninsula which mainly consists of a limestone that is characterized by karstic topography on its surface, it is expected that there are areas with elevated radon levels in soil gas as well as inside buildings above (e.g. houses, kindergartens, schools). Recently, from the autumn of 2013 until the spring of 2015, the radon measurements at more than 1000 randomly selected locations (in houses as well as in schools and kindergartens) were investigated. The obtained results will be presented and discussed.

Radon concentrations in soil gas in Istrian peninsula were measured in November of 2013 and 2014 and February of 2014 and 2015 with the AlphaGUARD and RM-2 measuring systems. The obtained average value of 103 kBq/m³ classifies the soil of Istria County, according to the used soil classification [2], into soil of high geogenic radon potential. It is important to emphasize that there are area with radon concentrations up to 500 kBq m³. In accordance with the obtained results the areas with elevated indoor radon levels as well as levels of radon in soil gas were identified and radon maps were generated using different geostatistical approaches.

Radon concentrations in the municipal water supply systems were also measured with AlphaGUARD system using procedure for quick determination of radon values. The highest measured value was 5.6 Bq/dm^3 and is much lower than the usual reference level of 100 Bq/dm^3 .

^[1] Radolić V., Vuković B., Stanić D., Katić M., Faj Z., Šuveljak B., Lukačević I., Faj D., Lukić M., Planinić J. : National survey of indoor radon levels in Croatia ; Journal of Radioanalytical and Nuclear Chemistry 269(2006)1, pp.87-90

^[2] Radolić V., Miklavčić I., Stanić D., Poje M., Krpan I., Mužević M., Petrinec B., Vuković B. : Identification and mapping of radon-prone areas in Croatia—preliminary results for Lika-Senj and the southern part of Karlovac Counties ; Radiation protection dosimetry 162(2014)1-2, pp.29-33.

RADON: A GOOD TRACER AND AN INVISIBLE ENEMY

Luis Santiago Quindos Poncela

LARUC, University of Cantabria, Cardenal Herrera Oria s/n, 39011, Santander, Cantabria, SPAIN

E-mail: <u>quindosl@unican.es</u>

Radon can be used as a naturally occurring tracer for a wide variety of environmental processes. By means of grab-sampling or continuous monitoring of radon concentration, and together with information coming from other indicators, is possible to assess several types of dynamic phenomena in air and water.

This presentation will show a brief review of the abovementioned use of radon and its progeny. As a first example, radon can be an atmospheric dynamics indicator, related with air mass interchange near land-sea discontinuities as well as for the study of vertical variations of air parameters.

Concerning indoor gas behavior, some results of the studies related with ventilation characterization performed in the Altamira cave (Cantabria , Spain) will be shown. Radon concentration changes were used as valuable indicator of the atmospheric dynamics inside the cave, providing essential information for the conservation of prehistoric paintings with more of 16000 years old.

Also variations of radon concentration in soil and underground water can provide relevant information about different geophysical phenomena. Nowadays the correlation between radon variations and seismic activity poses an active research field. The joint analysis of radon changes in water together with monitoring of parameters like electrical conductivity, pH, CO_2 and temperature provide information suitable to contribute to the establishment of reference conditions concerning seismic activity of a given area. In relation with this topic, some preliminary results obtained in thermal spa will be shown.

Finally, dose to workers by inhalation of radon are evaluated and for different workplaces are compared with the recommended values coming for ICRP Publications.

RADON PROBLEMS IN MINING AND POST-MINING AREAS IN UPPER SILESIA REGION, POLAND

Małgorzata Wysocka

Silesian Centre for Environmental Radioactivity Central Mining Institute, Katowice, Poland

E-mail: mwysocka@gig.eu

The results of the radon studies, performed in the Upper Silesia Region in Poland, have shown that radon indoor concentration levels depend first of all on the geological structure of subsurface layers. The essential factors, influencing radon migration ability, are mining-induced transformations of a rock mass. In some cases, significant variations of radon potential have been found at sites, located on similar geological structures and experiencing comparable mining effects.

In areas of significant deformations of the strata we observed easier migration and exhalation of radon from the ground caused by:

- activation of old faulting zones, what may additionally increase radon risk;
- disintegration of rock body over zones of historical shallow exploitation;
- particularly intense damages of strata in areas of overlapping of historical shallow mining and current deep exploitation of hard-coal;
- damages of constructions due the surface subsidence, creating pathways for easier radon migration into buildings.

We estimate, that in specific zones as described above, radon levels may exceed 300 Bq/m^3 in about 2% of dwellings.

Another problem, that may appear in post-mining areas, is related to the reclamation of radioactive contaminated areas. For example, significant radon exhalation from settling ponds of mine waters is often observed due to enhanced radium content in bottom sediments. This problem is more important, when concentration of radium isotopes in sediments is high due to discharge of radium-bearing waters into such ponds. The removal of bottom sediments from such ponds and/or reclamation of these reservoirs may lead to creation of zones with high radon potential.

As described above, a complex geology of the strata in Upper Silesia, the mining activity in the region and additionally the discharge of radium bearing waters into environment are the most significant factors, affecting radon potential and hazard in dwellings in this region.

THE CONCENTRATIONS OF ENVIRONMENTAL RADON IN CHINA

<u>Bo Chen</u>, Liping He, Weihai Zhuo^{*}

Institute of Radiation Medicine, Fudan University, 2094 Xietu Road, Shanghai 200032, China

*E-mail: <u>whzhuo@fudan.edu.cn</u>

Since 1980s, several nationwide or sub-nationwide surveys on indoor radon concentrations have been carried out in China. In each survey, ²²²Rn concentrations in several thousands of rooms were monitored by using active or passive methods. The results indicate that the average indoor ²²²Rn concentration has significantly increased in the past 3 decades. The main reasons for the increase are considered as the change of life style and the use of new types of building materials. Besides of the ²²²Rn surveys, indoor ²²⁰Rn concentrations were also investigated in some rural areas. It was found that the exposure to indoor ²²⁰Rn and its progeny was nearly the same or even exceeded of that of ²²²Rn and its progeny in some special dwellings or areas.

In recent years, the exposure to radon for several millions of non-uranium miners has also aroused the governmental concern. ²²²Rn surveys in about one hundred of non-uranium mines have been carried out. It was found that the concentrations largely varied with the mine types, and the concentration higher than 1000 Bq·m⁻³ could still be observed in some metal mines. Besides of ²²²Rn surveys in mines, several outdoor surveys have also revealed that the levels of outdoor ²²²Rn are increasing in some regions due to the TENORM.

As the large number of population and the vast territory, it is still hard to estimate the risk of radon in China. However, several projects have been scheduled to assess the potential risk and to control of radon in China.

RADON CONCENTRATIONS IN SCHOOLS AND IN DWELLINGS: A STUDY ON ASSOCIATION, CO-REGIONALISATION AND BIVARIATE MODELING

<u>P. Bossew¹</u>, Z.S. Žunić², Z. Stojanovska³, Z. Ćurguz⁴, D.Alavantic², H. Friedmann⁵, W. Ringer⁶

¹ German Federal Office for Radiation Protection (BfS), Berlin, Germany
 ² University of Belgrade, Institute of Nuclear Sciences "Vinča", 11000 Belgrade, Serbia
 ³ Goce Delcev University, Faculty of Medical sciences, Stip, Republic of Macedonia
 ⁴ University of East Sarajevo, Faculty of Transport, Doboj, Republic of Srpska
 ⁵ University of Vienna, Faculty of Physics, Vienna, Austria
 ⁶ Austrian Agency for Health and Food Safety (AGES), Linz, Austria

E-mail: pbossew@bfs.de

Most indoor radon (Rn) surveys concentrated on residential Rn, so far. People spend, however, significant part of their lifetime at work, in places different from home. Thus, Rn exposure at work places can contribute importantly to overall Rn exposure. Consequently, new Rn regulations such as the European Basic Safety Standards, emphasize limiting Rn exposure at work alike the one at home. A particularly important workplace is school, equally for students as for teachers and other staff. Several countries, therefore, started early with surveying Rn in schools and kindergartens. In addition, sampling schools is logistically simpler than residential surveys, so that school surveys may serve as surrogates of residential Rn surveys, which are far more demanding on resources.

One largely open question is, whether or to which degree there is a spatial relationship between Rn concentrations in schools and in homes. If there is one between these variables, it would allow estimating one from the other, or using both in joint spatial estimation. For physical reasons – because home and school Rn have partly the same sources, namely the ground below the buildings – one would expect that such relation or association exists. Other sources and controlling factors, specific to schools and homes and different between these types of buildings, may however obscure the relation. A further cause, which contributes to concealing that relation, is that naturally, schools and homes cannot be located at the same site, but in some distance from each other, over which the geogenic control can also vary. In fact, it is known that the geogenic radon potential is subject to high small-scale variability. The resulting problem of "non-collocated data" renders the analysis particularly complicated and affords specific statistical techniques.

In this contribution, we investigate four georeferenced bivariate (home, school) datasets with this respect: one originating from a pilot study in Sokobanja district, Serbia (where statistical association of the variables has been demonstrated); a dataset from Macedonia; one from Banja Luka, Republika Srpska, and one of a regional school survey in Upper Austria together with the values of the Rn potential (standardized residential indoor concentration) in that region.

As methods of spatial analysis applied to recover statistical association of spatially non-collocated variables, we apply different techniques, among them nearest-neighbour association, correlation of spatially aggregated means, cross-variography and categorical association. If successful, the result can be used for bivariate cross- and co-estimation of the variables.

We demonstrate methodology and first results, which show that the statistical association is not quite easy to recover. Weak association has the consequence that estimation of one from the other implies high uncertainty. We also propose physical reasons for our findings.

A02 THE POSSIBLE IMPACT OF WEATHER CONDITIONS ON INDOOR RADON CONCENTRATIONS

Fabio Barazza, Christophe Murith, Martha Palacios, Walther Gfeller

Federal Office for Public Health, Bern, Switzerland

E-mail: fabio.barazza@bag.admin.ch

The indoor radon concentration of a specific building can exhibit large variations over short and long time-scales. A significant part of these variations are caused by factors related to specific equipment, such as heating and mechanical ventilations and human actions, such as opening doors and windows. These lead to the typical seasonal variations commonly observed in northern countries, where radon levels are usually higher during the heating season than in summer.

On the other hand it has been suggested that weather conditions might have a significant impact on indoor radon levels^[1,2,3]. In order to further investigate the possible extent of this impact, we have started the continuous monitoring of indoor radon concentrations and weather conditions in and immediately outside a former schoolhouse in the Swiss Plateau at the beginning of 2014. The aim is to investigate which weather parameter has the strongest influence and to understand how the exhalation of radon gas from the soil might be regulated by the surrounding conditions. The building in question is not used regularly anymore and the radon measurements are performed in a space below the stairs with natural soil and mostly unaffected by human influence. A weather station is setup 20 meters from the building and records all relevant weather data hourly.

We find evidence that the outdoor temperature has the strongest impact on the indoor radon level. During the cold season (October-March) the indoor radon level can be well fitted by a quadratic function, with the outdoor temperature as only free variable. During the warmer season the indoor radon level is continuously increasing from April through September, even though the outdoor temperature range is rather small. We suggest that the soil temperature might have an influence and that its increase in summer causes less radon exhalation outdoors and therefore more radon exhalation indoors. In order to test this possibility we have started to measure also the radon level in the ambient air. The aim is to find an opposing trend of indoor and outdoor radon levels as a function of outdoor temperature.

^[1] Dolejs, J., Hùlka, J., The weekly measurement deviations of indoor radon concentration from the annual arithmetic mean. Radiat. Prot. Dosim., 104, 3, 253-258 (2003)

^[2] Marley, F., Investigation of the influences of atmospheric conditions on the variability of radon and radon progeny in buildings. Atmos Environ, 35, 31, 5347-5360 (2001)

^[3] Rowe, J.E., Kelly, M., Price, L.E., Weather system scale variation in radon-222 concentration of indoor air. Sci Tot Environ, 284, 157-166 (2002)

DOSE ASSESSMENT DUE TO RADON EXPOSURE IN DWELLINGS, SCHOOLS AND KINDERGARTEN

Zdenka Stojanovska¹, Zora S. Zunic², Kremena Ivanova³, Peter Bossew⁴, Blazo Boev¹, MartinaTsenova³, Vaso Taleski¹

¹ Goce Delcev University, Faculty of Medical sciences, Stip, Republic of Macedonia
 ² University of Belgrade, Institute of Nuclear Sciences "Vinča", Belgrade, Serbia
 ³ National Center of Radiobiology and Radiation Protection, Sofia, Bulgaria
 ⁴ German Federal Office for Radiation Protection, Berlin, Germany

E-mail: zdenka.stojanovska@ugd.edu.mk

Radon concentrations measurements were performed in 40 dwellings, 35 elementary schools and 5 kindergartens in 3 municipalities in Republic of Macedonia by two types CR-39 nuclear track detectors. In the dwellings, the measurements were performed with detectors commercially named RSKS for one year period from June 2013 to May 2014 in the most occupied rooms of the buildings: living room or bedroom. The detectors type Gamma 1 were exposed for the same period in the kindergartens playroom or bedroom. The measurements in schools were performed in one classroom with paired Gamma 1 detectors. One detector was exposed during the same period as detectors in the dwellings and kindergarten and other in the period of the school year duration, starting September 2013 to May 2014. In order to check reproducibility of the results paired RSKS and Gamma 1 detectors were exposed in five schools. We accepted equality of the results at 95% confidence level.

The distribution of the measured data in all observed buildings was well fitted by lognormal function. The geometric mean values of radon concentrations obtained for dwellings (129 Bq/m³), schools (127 Bq/m³) and kindergartens (125 Bq/m³) in these municipalities were higher than country average radon concentration (84 Bq/m³) reported in national survey. Taking into account different occupation time the estimated annual effective doses due to radon exposure were found to be 3.3 mSv in dwellings, 0.8 mSv in kindergartens, 0.4 mSv for teachers in schools and 0.3 mSv for children in schools. We obtained that different exposure time of detectors in schools did not influence annual effective dose for teachers and children.

RADON GENERATION AND DECAY FROM SOIL AND GROUNDWATER OF BUDHAKEDAR REGION, GARHWAL HIMALAYA, INDIA

<u>Subhash Chandra^{1,*}</u>, Ganesh Prasad², Sanjeev Kimothi³, Gurupad Singh Gusain⁴ and R.C. Ramola^{5,#}

¹ Department of Physics Govt. P.G. College Agastyamuni, Rudraprayg-246421, India
 ² Department of Physics Govt. P.G. College Purola, Uttarkashi-249185, India
 ³ Department of Physics SRHU, Doiwala, Dehradun-248140, India
 ⁴ Department of Physics Govt. P.G. College New Tehri, Tehri Garhwal-249001, India
 ⁵ Department of Physics H.N.B. Garhwal University, Badshahi Thaul Campus, Tehri Garhwal 249199, India.

*E-Mail: <u>subhash.physics@gmail.com</u>, [#] <u>rcramola@gmail.com</u>

Radon enters in the environment through diffusion and transport from the soil and ground surface. Atmospheric radon is considered to be the most effective element of health risk. Diffusion of radon through soil is strongly affected by the degree of water saturation of the soil pores. This paper reports the radon emanation power of soil samples in Budhakedar area of Garhwal Himalaya, India. The formulations are applied to the experimentally measured radon data from soil of the study area. The estimated rate of generation and decay of radon in Budhakedar area ranges from 6.8×10^{-5} Bq.m⁻³s⁻¹ to 89.9×10^{-5} Bq.m⁻³s⁻¹ and 1.4×10^{-5} Bq.m⁻³s⁻¹ to 42.9×10^{-5} Bq.m⁻³s⁻¹, respectively. The quantity of radon present in soil or in groundwater depends directly on trace concentration of radium in the earth's crust. It is observed that the total generated radon in soil of the earth crust is more than the decay of radon in the same medium. The generation and decay of radon can be described with the radon emanation rate measured by plastic track detector (LR-115 type II) technique for two different seasons of a year.

Keywords: Radon; Generation; Decay; Groundwater; Soil-Gas

FACTORS UNDERLYING PERSISTENTLY HIGH RADON LEVELS IN A HOUSE IN A KARST LIMESTONE REGION OF IRELAND

Long S.¹, Fenton D.¹, Scivyer C.² and Monahan E.³

¹ Environmental Protection Agency/Office of Radiological Protection, Dublin, Ireland ² Building Research Establishment, Watford, United Kingdom ³ All Clear Radon, Wexford, Ireland

E-mail: s.long@epa.ie

The remediation of buildings with elevated radon concentrations is generally straightforward. However, in some cases a number of attempts may be needed to reduce concentrations to below the reference level and, occasionally, it may be impossible to reduce concentrations to below the reference level in a cost effective way. This paper details the work carried out between 2004 and 2012 to reduce radon concentrations in a house with initial radon concentrations of almost 1500 Bq/m³. Over this period high radon levels were consistently recorded despite the introduction of various radon remedial measures. Remedial work was carried out on 10 occasions with 29 radon tests carried out to measure the effect of this work.

The paper describes the structure of the house and the karst geology that it is built on and the likely contribution of these factors to the difficulties encountered reducing concentrations. Ultimately, radon concentrations were reduced to about 450 Bq/m³ but no further reductions were considered practicable without substantial and costly renovation to the house. Nonetheless, the remedial work carried out to date has resulted in a significant reduction in the risk to the homeowner of developing lung cancer. This work has also added to the understanding of radon remediation techniques in Ireland particularly for houses built on karst limestone.

NATURAL RADIOACTIVITY SURVEY ON SOILS ORIGINATED FROM SELECTED SITES OF THAILAND AS POTENTIAL SITES FOR NUCLEAR POWER PLANTS FROM RADIOLOGICAL VIEWPOINT

Rawiwan Kritsananuwat^{1,2} and <u>Sarata Kumar Sahoo^{1*}</u>

¹Research Centre for Radiation Protection, National Institute of Radiological Sciences, 4-9-1 Anagawa, Inage, Chiba, Japan ²Department of Nuclear Engineering, Chulalongkorn University, 254 Phayathai Road, Pathumwan, Bangkok, Thailand

E-mail: sahoo@nirs.go.jp

Surface soil samples were collected from selected provinces in the southern part of Thailand as potential sites to set up thermal and nuclear power plants. Concentrations of ²³⁸U and ²³²Th were determined using inductively coupled plasma mass spectrometry (ICP-MS) and gamma spectroscopy with HPGe (High purity germanium) detector was used for ⁴⁰K determination. Activity concentrations ranged from 4.4–121.9 Bq kg⁻¹ for ²³⁸U, 5.8–169.7 Bq kg⁻¹ for ²³²Th and 5–1422 Bq kg⁻¹ for ⁴⁰K. The radiation hazard parameters were evaluated from activity concentration of ²³⁸U, ²³²Th and ⁴⁰K in accordance with the UNSCEAR 2000 report. The estimated doses due to external hazard indices as well as radium equivalent activity were below permissible limit.

R. Kritsananuwat, S. K. Sahoo, M. Fukushi, K. Pangza, S. Chanyotha: Radiological risk assessment of 238 U, 232 Th and 40 K in Thailand coastal sediments at selected areas proposed for nuclear power plant sites; Journal of Radioanalytical and Nuclear Chemistry, 303 (2015)1, pp.325 – 334.

LONG-TERM MEASUREMENTS OF RADON, THORON AND THEIR AIRBORN PROGENY IN 25 SCHOOLS IN REPUBLIC OF SRPSKA

Z. Curguz¹, <u>Z. Stojanovska²</u>, Z.S. Zunic³, P. Kolarž⁴, T. Ischikawa⁵, Y. Omori⁵, R. Mishra⁶, B.K. Sapra⁶, J. Vaupotič⁷, P. Ujić³, P. Bossew⁸

¹ University of East Sarajevo, Faculty of Transport, Doboj, Republic of Srpska

²Goce Delcev University, Faculty of Medical Sciences, Stip, Republic of Macedonia

³ University of Belgrade, Institute of Nuclear Sciences "Vinča", 11000 Belgrade, Serbia

University of Belgrade, Institute of Physics,, Serbia

⁵ Fukushima Medical University, Department of Radiation Physics and Chemistry, Hikariga-oka 1, Fukushima, 960-1295, Japan

⁶Bhabha Atomic Research Centre, Radiological Physics and Advisory Division, Mumbai, India

⁷ Institute Jozef Stefan, Radon Centre, Jamova 39, 1000 Ljubljana, Slovenia

⁸ German Federal Office for Radiation Protection, Köpenicker Allee 120-130, 10318 Berlin, Germany

E-mail: zdenka.stojanovska@ugd.edu.mk

This article reports results of the first investigations on indoor radon, thoron and their decay products concentration in 25 primary schools of Banja Luka, capital city of Republic Srpska. The radon and thoron measurements have been carried out in the period from May 2011 to April 2012 using 3 types of commercially available nuclear track detectors, named: long-term radon monitor (GAMMA 1), and radon-thoron discriminative monitor with nuclear track detectors (RADUET) while equilibrium equivalent radon concentration (EERC) and equilibrium equivalent thoron concentrations (EETC) measured by Direct Radon Progeny Sensors/Direct Thoron Progeny Sensors (DRPS/DTPS) were exposed in the period November 2011 to April 2012 . In every school the detectors were positioned at 8-10 cm distance from the wall. The obtained geometric mean concentrations were 99 Bq m^{-3} for radon and 51 Bq m^{-3} for thoron. Those for equilibrium equivalent radon concentration (EERC) and equilibrium equivalent thoron concentrations (*EETC*) were 11.2 Bq m⁻³ and 0.4 Bq m⁻³, respectively. The correlation analyses showed weak relation only between radon and thoron concentrations as well as between thoron and *EETC*. The influence of the school geographical position and factors linked to buildings characteristic in relation to measured concentrations were tested. The geographical position and of floor significantly influence radon concentrations while thoron concentrations depend only from building materials (ANOVA, $p \le 0.05$). The obtained geometric mean values of the equilibrium factors are 0.123 for radon and 0.008 for thoron.

Keywords: Indoor air, radon, thoron, primary schools, nuclear track detectors

HYDROCHEMISTRY AND RADON ISOTOPES IN GROUNDWATER AND EMISSION FROM ROCK OUTCROP AROUND AREAS OF HIGH RADIOMETRIC ANOMALIES IN NE, NIGERIA

¹<u>A. S. Arabi</u>, ¹I. I. Funtua, ¹B. B. M. Dewu, and ²Kwaya, M. Y.

¹Centre for Energy Research and Training, Ahmadu Bello University, Zaria-Nigeria ²Department of Geology, Usman Danfodio University, Sokoto-Nigeria

E-mail: saarabi@abu.edu.ng

High radiometric values were observed on aero-radiometric map of part of northeastern Nigeria and this might indicate abnormal occurrence of naturally occurring radioactive materials in the area. Information on groundwater radiochemistry is essential in the understanding of interaction between host rock constituents, groundwater quality and its fitness for consumption. Inhaled/ingested radon (gas) isotopes originating from soils and rocks and dissolve in ground water for example, can lead to health risk, just as deficiency or too much of some mineral elements in groundwater can be.

In this study, physico-chemical parameters of groundwater from the study area were determined together with radon and thoron gas to evaluate their implications on the worth of groundwater from the area for consumption. The study identified five water types (Mg-Ca-Na-HCO3, Mg-Ca-Cl), with percentage distribution of 45.7%, 22.8%, 14.28%, 14.28% and 2.85%, respectively. Mg-Ca-Cl water types indicate stagnant waters and are mostly unfit for consumption. Radon concentration (Bq/m³) ranges from 731 ± 4.9 to $84,300\pm530$ with equivalent 311.91 Bq/m³, effective dose between airborne radon contribution of 2.71 to 0.13 to 15.60 mSv/yr and a working level (WL) range of 0.09 to 4.39. Radon and thoron exhalation from aquifer materials in the area ranged from 62.5 ± 4 to 150 ± 10 Bq/m³ and 12±4 to 1250±38 Bq/m³, respectively. Water types and radon isotopes distribution were closely related to the groundwater flow pattern of in the area. High radon and thoron values in groundwater were mainly recorded in wells with very high hardness and equipped with hand pumps. Most of the water samples (68.75%) will contribute to airborne radon that will translate to a dose >1 mSv/yr standard set for the public.

Keywords: Nigeria; water type; groundwater flow; Radon/thoron; inhalation

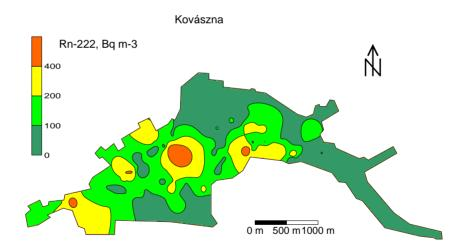
INFLUENCE OF GEOGAS SEEPAGE ON INDOOR RADON

István Csige¹, Sándor Csegzi², Sándor Gyila³

¹MTA Atomki, H-4001 Debrecen Bem ter 18/c, Hungary ²University of Medicine and Pharmacy of Marosvásárhely, Romania ³Hospital of Cardiology, Covasna, Romania

E-mail: csige.istvan@atomki.mta.hu

In most of the cases the source of elevated concentrations of indoor radon is the soil. Depressurized indoor environment sucks radon rich soil gas into the interiors of buildings through cracks and joints of the floor. On the other hand, overpressurized soil gas due to seepage of geogases can significantly enhance this process. Geogas efflux may have different origin, such as post volcanic degassing, metamorphic degassing and chimney effect on karst terrains.



In this work, we have done representative radon surveys for several settlements in areas affected by geogas seepages. We found that the presence of geogas seepage significantly increases the radon levels in houses situated in areas with enhanced soil gas exhalation rate. Model calculations of subsurface transport of mofetta gases and radon revealed the influencing effects of weather conditions on seepage velocity and ²²²Rn activity concentration in soil.

AIR CONDITIONING IMPACT ON THE DYNAMICS OF EFFECTIVE DOSE DUE TO RADON AND ITS SHORT-LIVED DECAY PRODUCTS

<u>Dominik Grządziel¹</u>, Krzysztof Kozak¹, Jadwiga Mazur¹, Bernard Połednik², Marzenna R.Dudzińska², Izabela Bilska²

¹Institute of Nuclear Physics PAN, Radzikowskiego 152, 31-342 Kraków, Poland 2 Lublin University of Technology, Nadbystrzycka 40B, 20-618 Lublin, Poland

E-mail: Dominik.Grzadziel@ifj.edu.pl

Measurements of radon and its progeny in attached and unattached fractions makes it possible to determine effective inhalation dose.

The paper presents the results of two series of measurements carried out in the auditorium of Environmental Engineering Faculty (Lublin University of Technology, Poland). The study encompassed the measurements of radon and its progeny (in attached and unattached fractions) as well as indoor air parameters: temperature, relative humidity, air pressure, number and mass concentrations of fine aerosol particles. The measurements were carried out during several periods of time: with air-conditioning switched off all the time, switched on and with its typical use: switched on during the day and off in the night. Moreover, some additional parameters of the air-conditioning work were taken into account: stream flow, air recirculation. The separation of radon progeny into attached and unattached fractions allow to determine dose conversion factor (DCF) and, respectively, to determine inhalation dose for lecturers and students in the auditorium. It was observed that air-conditioning influence significantly the dynamics of radon and its progeny concentration and hence levels of effective inhalation dose.

The significant increase of the mean radon progeny concentration (in both fractions) from 1.2 Bq/m^3 to 5.0 Bq/m^3 occurred when air conditioning was working during a day and switched off during night. This also resulted in increasing inhalation dose from 0.005 mSv/y to 0.016 mSv/y (assuming residence time in auditorium at the level of 200 hours per year). Furthermore changing amount of recirculated air caused a decrease of the mean radon concentration from 30 Bq/m^3 to 12 Bq/m^3 and reducing the mean radon progeny concentration from 1.4 Bq/m^3 to 0.8 Bq/m^3 . This resulted in the reduction of inhalation dose from 0.006 mSv/y to 0.003 mSv/y.

Acknowledgements:

Work performed within the research project "The influence of indoor air parameters on the dynamics of radon and its progeny concentrations", financed by National Science Centre, contract No. 7454/B/TO2/2011/40.

CONTRIBUTION OF RADON PROGENY TO THE EXTERNAL GAMMA DOSE: THE EXPERIENCE AT LNR

Gutierrez-Villanueva J.L.¹, Sainz C.¹, Fuente I.¹, Quindos Poncela, L., Correa, E.

 ¹ RADON Group, Faculty of Medicine, University of Cantabria, Avda Cardenal Herrera Oria s/n, 39011 Santander, Spain
 ² CIEMAT, DMA Recuperacion Radiologica Ambiental, Ed. 49, Avda Complutense 40, 28040

Madrid, Spain

E-mail: gutierrezjl@unican.es

The new Basic Safety Standards (BSS) for protection against the dangers arising from exposure to ionising radiation came into force in January 2014 [1]. This document introduces radon gas into the system of radiological protection for the first time. The Directive maintains the current annual effective dose limits for occupational and public exposure situations. For the case of workplaces, radon is considered to be an existing exposure situation when it enters from the ground into the building. Such radon exposures can be significant and not negligible.

It is a common practice to avoid considering the contribution of radon daughters to the external gamma dose. There are several publications where there is no evidence of correlation between these two parameters. However, in most of them radon concentrations are relatively low (less than 1000 Bq m⁻³). It is possible to find in the literature works which undertake the contribution of radon gas to the gamma dose, but they are based on numerical calculations only.

We present a study aiming to determine the contribution of radon to the external dose performed at the Laboratory of Natural Radiation (Ciudad Rodrigo, Spain). This building has radon concentrations and external gamma radiation subjected to daily variations due to changes in environmental conditions [2]. In our work, we analyse more than 5000 data obtained during one year of monitoring both parameters. The maximum radon concentration was 205 kBq m⁻³ (median 22 kBq m⁻³) and 1.5 μ Gy h⁻¹ for the absorbed dose rate (median 0.3 μ Gy h⁻¹). We also include the time series data of meteorological parameters to complete the study together with particle distribution in the building.

Our main findings reveal that there is an excellent linear correlation between radon concentration indoors and absorbed gamma dose rate in the same room. In addition, we performed analysis of this relation considering different bins of radon concentrations, especially paying attention to the reference level of 300 Bq m⁻³ [1]. To sum up, our results reveal that contribution of radon to the external gamma dose rate must be considered significant for those cases where exposures are higher than 1000 Bq m⁻³.

^[1] Council Directive 2013/59/Euratom of 5 December 2013 laying down basic safety standards for protection against the dangers arising from exposure to ionising radiation. Council Directive 2013/59/EURATOM

^[2] J.L. Gutierrez-Villanueva, C. Sainz, I. Fuente, J.C. Sáez-Vergara, E. Correa, L.S. Quindos Poncela: Intercomparison exercise on external gamma dose rate under field conditions at the laboratory of natural radiation (Saelices el Chico, Spain). Radiation protection Dosimetry 155 (2013) 4, pp.459-466.

COMPARATIVE ANALYSIS OF RADON CONCENTRATIONS DERIVED FROM SEPARATE INDOOR RADON SURVEYS CONDUCTED IN DWELLING AND SCHOOL SITES IN KUWAIT

Jamal Al-Hubail¹, Darwish Al-Azmi²

¹ Department of Civil Engineering Technology ² Department of Applied Sciences College of Technological Studies, Public Authority for Applied Education and Training, P.O. Box 42325, 70654 Shuwaikh, Kuwait

E-mail: jaalhubail@hotmail.com

Comparative analysis of two radon concentration surveys carried out in different parts of Kuwait was conducted; one survey was carried out in different locations within dwellings, and the other was carried out in classrooms of secondary schools. Both studies involved short-term radon measurements. Packard Pico-Rad vials containing small amounts of activated charcoal were exposed for two days in different dwellings (living rooms, bedrooms, basements) and then analyzed with liquid scintillation counting, while the active radon monitor "AlphaGUARD" was used to measure radon in the classrooms by keeping it in each location (classroom) for two days to provide the average readings of 48 hour sampling measurements.

For expanded comparison, other data are also included that were obtained from measurements performed for indoor radon concentrations in elementary schools in Kuwait as well as in Tunis, the capital of Tunisia. The measurements in Tunis were carried out in schools building which are more than 100 years old, and these measurements were long-term measurements with nuclear track detectors.

Despite the difference of geographical locations, site locations, building structures, seasons and level of occupation, the average radon concentration levels were found to be less than the ICRP (1993) recommended action level of 200–600 Bq/m3 and within limits of countries with similar climate conditions.

Keywords: Radon, School Buildings, Kuwait schools, dwelling

THE CHARACTERITICS OF ²²²Rn/²²⁰Rn CONCENTRATION FROM SOIL GAS IN SHENZHEN CITY (SOUTHERN PART OF CHINA) <u>Wang Nanping^{1,2}*</u>, Meng Xiaohong^{1,2}, ChXingming Chu^{1,2}

¹Key Laboratory of Geo-detection (China University of Geosciences, Beijing), Ministry of Education, Beijing, China

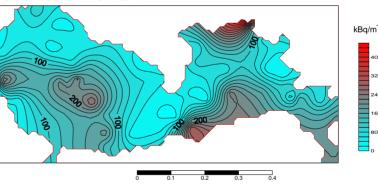
² School of Geophysics and Information Technology, Beijing, China

E-mail: npwang@cugb.edu.cn

Shenzhen City (SC), located in the southern part of china and bordered with Hongkong, is a city with high radiation background, where mainly covered with the Middle and Late Jurassic and the Cretaceous biotitic-granite. The mean gamma air absorbed dose rates is 82.1±33.0 nGyh⁻¹ and the range is from 1.9 nGyh⁻¹ to 368 nGyh⁻¹ in SC, estimated from uranium-238, thorium-232 and potassium-40 radioactivity concentration by the airborne gamma-ray spectrometry. So a preliminary investigation of ²²²Rn/²²⁰Rn concentration in soil gas in SC was conducted using a portable semiconductor radon monitor RAD7 for understanding ²²²Rn/²²⁰Rn level and distribution in different types of rocks and soils in 2013 in Guangdong Province of China.

The characteristics and distributions of ²²²Rn/²²⁰Rn from soil gas are obviously related with geological lithology in SC. ²²²Rn concentrations vary from 39.8 to 369.7 kBqm⁻³ and from 14.6 to 118.3 kBqm⁻³ in weathered granite products and sediments or lava, respectively, while ²²⁰Rn concentrations are from 102.8 to 435.0 kBqm⁻³ and 2.22 to 95.8 kBqm⁻³. The ²²²Rn and ²²⁰Rn average values of the total 69 samples are 86.0±72.1 kBqm⁻³ and 117.7±85.0 kBqm⁻³, respectively. The contour map of ²²⁰Rn concentration in soil gas in SC is shown as in Figure 1. The sites with high ²²⁰Rn value measured are mainly located in the areas hosted by the weathered granite products. Comparison with the distribution of ²²²Rn concentration, the areas of high ²²⁰Rn values are larger. ²²⁰Rn concentrations have no statistically significant variations from depths of 20 to 160 cm with an interval of 20 cm, but ²²²Rn concentrations increase as the depths increase in the sites of Wutongshan Mountain and Laiwushan Mountain.

Our preliminary radon investigations show that: (1) the characteristics and distributions of ²²²Rn/²²⁰Rn concentration from soil gas in SC are obviously related with local lithology and geological formation. High ²²²Rn/²²⁰Rn concentrations were observed in soil gas in the outcrops of weathered granite or filled back granite sands. (2) The distribution model of ²²²Rn is near as same as that of ²²⁰Rn. (3) ²²⁰Rn concentrations have no statistically



significant variation as depth, but ²²²Rn concentration increases as sampling depth increases. The investigation suggests that we should pay attention to ²²⁰Rn contribution in radon mapping in SC, as well as in indoor radon survey and dose assessment.

The research was supported by National Natural Science Foundation of China (No. 41474107, No.41274133 and 41074096).

^[1] Shengqing Xiong, Nanping Wang, Zhengguo Fan, Mapping the terrestrial air-absorbed gamma dose rate based on the data of airborne gamma-ray spectrometry in southern cities of China, J. of Nuclear Science and Technology 49(2012)1,pp.61-70

^[2] Kang, Z., Wang Y., Wang X., Wei, Y. and Deng, L. Shenzhen Geology. (Beijing: Geological Publishing House) (2009) ISBN 9787116060128 (In Chinese).

^[3] Wang N. Peng A., and Xiao L. et al. The level and distribution of 220Rn concentration in soil-gas in Guangdong Province, China, RADIAT. PROT. DOSIM., 52(2012)(1-3), pp.204-209

^[4] Nanping WANG*, Lei XIAO, Canping LI, Shaomin LIU, Ying HUANG, Dongliang LIU, Mali PENG Distribution and Characteristics of Soil Gas Radon in a High Radiation Background City in CHINA, Journal of Nuclear Science and Technology 48(2011)5, pp.751-75

DEVELOPMENT OF AN ELECTRONIC MONITOR FOR THE DETERMINATION OF INDIVIDUAL RADON AND THORON EXPOSURE

<u>Josef Irlinger</u>¹, S. Trinkl, M. Wielunski, W. Rühm² ¹ HMGU, Ingolstädter Landstraße 1, 85764 Oberschleißheim, Germany E-mail: josef.irlinger@helmholtz-muenchen.de

The carcinogenic effect of the radio isotope Rn-222 of the noble gas radon and its progeny, as well as its residential distribution, are well studied [1]. In contrast, the knowledge about the effects and average dwelling concentration levels of its radio isotope Rn-220 ("thoron") is still limited [2]. Generally, this isotope has been assumed to be a negligible contributor to the effective annual dose. However, only recently it has been pointed out in several international studies [3]–[6], that the dose due to thoron exceeds the one from Rn-222 under certain conditions. Additionally, radon monitors may show a considerable sensitivity towards thoron which was also not accounted for in general [7], [8]. Therefore a reliable, inexpensive exposimeter, which allows distinguishing between decays of either radon and thoron, is required to conduct further studies.

Recently an electronic radon/thoron exposimeter which features small size, low weight and minimal power consumption was developed at the Helmholtz Center Munich (HMGU) [9]. The design is based on the diffusion chamber principle and employs state-of-the-art alpha particle spectroscopy to measure activity concentrations. The device was optimized via inlet layout and filter selection for high thoron diffusion. Calibration measurements showed a similar sensitivity of the monitor towards radon and thoron, with a calibration factor of $cf_{Rn-222} = 16.2 \pm 0.9 \text{ Bq}\times\text{m}^{-3}$ /cph and $cf_{Rn-220}=14.4\pm0.8 \text{ Bq}\times\text{m}^{-3}$ /cph, respectively. Thus, the radon sensitivity of the device was enhanced by a factor two compared to a previous prototype [10]. The evaluation method developed in this work, in accordance with ISO 11665 standards [11], was validated by intercomparison measurements. The detection limits for radon and thoron were determined to be $C_{Rn-222}^{\#}=44.0 \text{ Bq}\times\text{m}^{-3}$ and $C_{Rn-220}^{\#}=40.0 \text{ Bq}\times\text{m}^{-3}$, respectively, in case of a low radon environment, a one-hour measurement interval, and a background count rate of zero. In contrast, in mixed radon/thoron concentrations where the Po-212 peak must be used for thoron concentration determination, a calibration factor of $cf_{Rn-220}=100\pm10$ ~8 Bq×m⁻³/cph was measured, yielding a detection limit of $C_{Rn-220}^{\#}=280.0 \text{ Bq}\times\text{m}^{-3}$.

Further, Monte Carlo (MC) simulations were performed by means of various codes including Geant4, to study the effect of the variation of parameters influencing the calibration factors. The results showed reasonable agreement between simulated and acquired spectra, with differences being below 8%, thus validating the employed simulation model. The simulations indicated a significant impact of environmental parameters, such as temperature and pressure, on the measured spectra and accordingly on the calibration factor. Therefore the calibration factor was quantified as a function of temperature, relative humidity and pressure as well as chamber volume. For devices with increased detection volume a considerable influence of air density changes, corresponding to altitudes from 0-5000 m, and temperatures from -25 to 35 °C, on the calibration factor of up to 32% was observed. In contrast, for devices with standard housing the calibration factor changed only up to 4%.

This indicates that Monte-Carlo simulations are a valuable tool to predict the sensitivity of exposimeters and their dependence on influencing parameters.

S. Darby at al. "Radon in homes and risk of lung cancer: collaborative analysis of individual data from 13 European case-control studies," BMJ, vol. 330, no. 7485, p. 223, Jan. 2005.

^[2] S. Tokonami, "Why is 220Rn (thoron) measurement important?," Radiat. Prot. Dosimetry, vol. 141, no. 4, pp. 335–339, Oct. 2010.

^[3] B. Shang, B. Chen, Y. Gao, Y. Wang, H. Cui, and Z. Li, "Thoron levels in traditional Chinese residential dwellings," Radiat. Environ. Biophys., vol. 44, pp. 193–199, 2005.

^[4] J. Chen, D. Moir, A. Sorimachi, and S. Tokonami, "Characteristics of thoron and thoron progeny in Canadian homes," Radiat. Environ. Biophys., vol. 50, pp. 85–89, 2011.

^[5] J. McLaughlin at al. "Long-term measurements of thoron, its airborne progeny and radon in 205 dwellings in Ireland," Radiat. Prot. Dosimetry, vol. 145, no. 2–3, pp. 189–193, Jan. 2011.

^[6] B. Shang, J. Tschiersch, H. Cui, and Y. Xia, "Radon survey in dwellings of Gansu, China: The influence of thoron and an attempt for correction," Radiat. Environ. Biophys., vol. 47, pp. 367–373, 2008.

^[7] S. Tokonami, M. Yang, and T. Sanada, "Contribution from thoron on the response of passive radon detectors.," Health Phys., vol. 80, no. September 2000, pp. 612–615, 2001.

^[8] A. Vargas and X. Ortega, "Influence of environmental changes on integrating radon detectors: results of an intercomparison exercise," Radiat. Prot. Dosimetry, vol. 123, no. 4, pp. 529–536, Mar. 2007.

^[9] J. Irlinger, M. Wielunski, and W. Rühm, "Thoron detection with an active Radon exposure meter—First results," Rev. Sci. Instrum., vol. 85, no. 2, p. 022106, Feb. 2014.

^[10] F. L. Karinda, B. Haider, and W. Rühm, "A new electronic personal exposure meter for radon gas," Radiat. Meas., vol. 43, no. 2–6, pp. 1170–1174, Feb. 2008.

^[11] ISO, Measurement of radioactivity in the environment. International Organization for Standardization, 2012.

PoCAMon - PERSONAL ONLINE CONTINUOUSE AIRMONITOR NOT ONLY FOR RADON AND THORON DECAY PRODUCTS T. Streil, V.Oeser

SARAD GmbH, Wiesbadner Str. 10, 01159 Dresden

E-mail: streil@sarad.de

The PoCAMon combines a very compact design with a high flow rate and long battery life. Its size and weight are still acceptable for carrying by one person.

The unit measures long-lived aerosols as well as short-lived Radon/Thoron daughters by alpha spectroscopy and beta counting. The radioactive aerosols and particles are collected on the surface of a high resolution membrane filter. The alpha and beta decays on the filter are measured by a high-end semiconductor radiation detector (400 mm²). This allows a perfect separation of the different decay products.

The increased pump rate (more than 3 l/ min) is suitable for lower detection limits. The low noise rotary van pump is processor controlled and guarantees a constant flow rate over the hole measuring time. A sensor measures permanently the pressure drop on the filter in order to recognize an exhausted or perforated filter instantly.

With the 3.8 Ah NiMH battery pack the PoCAMon achieves an operation time of more than 30 hours.

The quality control is a main issue of any radiation measurement. Therefore the PoCAMon records a complete alpha spectrum for each measured value. This allows the monitoring of the device's perfect operation in each moment of the measurement.

There are options for additional sensors for carbon monoxide and combustible gases as needed in underground mines.

All measured data are stored in a 2GB memory card and can be accessed with a PC or laptop via a USB interface. Data transmission and device control can also be done via wireless ZigBee network or via a server for stationary operation with network access. A barometric pressure sensor and a GPS receiver are optional features of the device.

TECHNICAL PROCEDURE TO DETERMINE THORON INDOOR CONCENTRATION BY LR-115 TYPE II

Nguyen Thi Thu Ha, Le Dinh Cuong

Institute for Nuclear Science and Technology, Vietnam

E-mail: thuhaus@gmail.com

Thoron (Tn), an invisible, odorless, heaviest (nine times heavier than air) and radioactive gas is an aberration. The purpose of this project is to measure separately Rn-222 and Rn-220 (thoron). We have used two types of chamber: urban-cup and 3x3 box with LR-115, Type- II (Kodak Pathe, France) detector. We have investigated how LR-115 work for Tn by using Monazite ore to simultaneously measure Rn-222 and Rn-220. To carry out experiment we are using urban-cup, 3x3 box with and without PE membrane. Urban cup and 3x3 box with PE membrane only detect Rn-222, whereas without PE membrane they detect total Rn-222 and Rn-220. The precision was evaluated by duplicate measurement at 8 cm detector-source distance with standard deviation less than 2.54%. In order to test technical procedure, we have sent detectors to NIRS, Japan for calibration exposure. After the detectors have been exposed at NIRS, we carry out following all steps of procedure which is 0.21 [tracks.cm⁻²/Bq.m⁻³.h] and we constructed the curve between integrated Rn-220 concentration and track density with factor R² = 0.975.

UPGRADE OF THE UNATTENDED BATTERY- OPERATED THORON PROGENY MEASUREMENT DEVICE

Lu Guo^{1,2}, Oliver Meisenberg¹, Jochen Tschiersch¹, Qiuju Guo²

 ¹Helmholtz Zentrum Muenchen, German Research Center for Environmental Health, Institute of Radiation Protection, Neuherberg, Germany
 ²State Key Laboratory of Nuclear Physics and Technology, Peking University, Beijing, China

E-mail: <u>lu.guo@helmholtz-muenchen.de</u>

An Unattended Battery-Operated Thoron Progeny Measurement Device (UBPM) was introduced for thoron (Rn-220) progeny measurement in inhabited dwellings ^[1]. It is a kind of passive detector which uses high voltage electric field to precipitate negatively charged and neutral radon and thoron progenies on sampling substrates. As sampling substrates, aluminium foil covered solid-state nuclear track detectors (CR-39) are used. It is used for the assessment of thoron progeny concentration in inhabited dwellings. However, the influence of radon on the thoron progeny result, which was necessary for measurements in mixed radon and thoron atmosphere, was unknown. In addition, the same principle of operation should be applicable for the direct measurement of radon decay products.

This study upgraded the device by using aluminium foils of two thicknesses to discriminate 7.69 MeV and 8.78 MeV alpha particles emitted respectively by radon progeny Po-214 and thoron progeny Po-212, in order to measure radon and thoron progeny concentrations simultaneously.

Efficiencies were calibrated and applicability of the device in various environmental conditions was tested during the calibration.

Experiment results showed the efficiencies of radon and thoron progeny on the substrate covered by thicker aluminium foil are 0.52 tracks/($Bq/m^3 \times d$) and 13.5 tracks/($Bq/m^3 \times d$) respectively. Po-214 will contribute more than 10% of the tracks on that area, when the device is used in mixed radon and thoron atmosphere. According to the environmental applicability test, this device can operate with repetitious accuracy in ordinary conditions (humidity<70%, unattached fraction<6%).

The updated UBPM device, which is silent, power supply independent, and can evaluate concentrations of both radon and thoron progeny simultaneously, is suitable for long period dose assessment in inhabited dwellings for both radon isotopes.

^[1] Gierl, S., Meisenberg, O., Wielunski, M. and Tschiersch, J. : An unattended device for high-voltage sampling of thoron progeny. Rev. Sci. Instrum. 85, (2014).

RADON AND THE LUNG CANCER – A REAL EFFECT OR JUST AN ASSUMPTION?

Krzysztof W. Fornalski¹, Ludwik Dobrzyński²

¹ PGE EJ 1 Sp. z o.o., Technology and Operations Office, Warsaw, Poland ² National Centre for Nuclear Research (NCBJ), Otwock-Świerk, Poland

E-mail: krzysztof.fornalski@gmail.com

The subject of the potential lung cancer and radon concentration is present in the scientific literature for years. To check whether this correlation is real or if it is just an assumption, the influence of the ²²²Rn ionizing radiation on the lung cancer risk examined in 28 papers was reanalyzed using seven alternative dose-response models. The risks of incidence and mortality were studied in two ranges of low annual equivalent radiation dose: 0-70 mSv per year (391 Bq m⁻³) and 0-150 mSv per year (838 Bq m⁻³). The assumption-free Bayesian statistical methods were used. The analytical results demonstrate that the published incidence and mortality data do not lead to the conclusion that radiation dose is associated with increased risk in this range of the doses. This statement is based on the fact that the model assuming no dependence of the lung cancer induction on the radiation doses is at least circa 90 times more likely to be true than the other models tested, including the linear no-threshold (LNT) model.

[1] Fornalski K.W., Dobrzyński L.: Pooled Bayesian analysis of twenty-eight studies on radon induced lung cancers, Health Physics, vol. 101, no. 3, 2011, pp. 265-273.

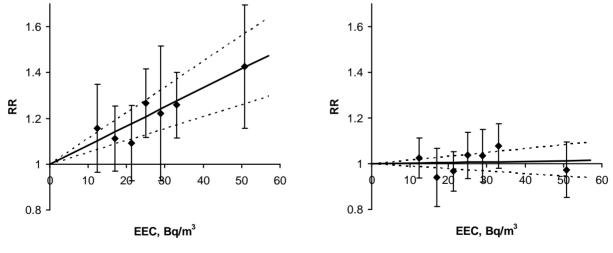
LUNG CANCER MORTALITY AND RADON EXPOSURE IN RUSSIA

Ilia Yarmoshenko, Georgy Malinovsky, Michael Zhukovsky

Institute of Industrial Ecology, Ekaterinburg, Russia

E-mail: ivy@ecko.uran.ru

More than 400,000 measurements of indoor radon equivalent equilibrium concentration (ECC) were performed by regional departments of Rospotrebnadzor (government body, in particular, responsible for radiation protection) since 2008. The data for 83 regions of Russia are summarized in annual reports issued by Saint-Petersburg Ramzaev Research Institute of Radiation Hygiene. By the same manner Moscow Hertzen Cancer Research Institute collects and summarize the data on oncological morbidity and mortality in Russia. We compare the data of these databases in order to investigate the association between the lung cancer and indoor radon exposure in Russian population. Average radon ECC for each region was estimated using the annual reports for the period 2008-2013. Average standardized lung cancer mortalities among males and females were estimated as well using the reports for the period 2008-2012. To study the relationship between exposure and mortality, obtained information was divided into seven exposure intervals. Relative risk (RR) was estimated as ratio between average mortality within each exposure interval and background mortality. Dependences between RR of lung cancer and radon ECC for females and males are presented on Figure 1.



a)

b)

Figure 1. Dependence between RR of lung cancer and radon ECC for females (a) and males (b). points – RR, whiskers – 90% CI, solid line – linear dependence, dash line – 90% CI of linear dependence.

Slope factor of linear dependence between indoor radon exposure and lung cancer RR are 0.026 (-0.11–0.17) and 0.83 (0.52–1.12) per 100 Bq/m³ of radon EEC for males and females respectively (with 90% CI). Obtained results can be explained by confounding effect of the tobacco smoking. Significant excess risk of lung cancer in female population can be associated with radon exposure and low prevalence of smoking.

RADIATION DOSES TO DOCTORS, NURSES AND PATIENTS DUE TO RADON SHORT-LIVED PROGENY FROM THE INHALATION OF AIR IN URBAN HEALTH CENTRES

A. Matrane, M.A. Misdaq, A. Mortassim, Z. Essaouif

Nuclear Physics and Techniques Laboratory, Faculty of Sciences Semlalia, BP.2390, University of Cadi Ayyad, Marrakech, Morocco (URAC-15 Research Unit Associated to the CNRST, Rabat, Morocco)

E.mail: misdaq@uca.ma

Alpha-and beta-activities per unit volume of air due to radon (²²²Rn), thoron (²²⁰Rn) and their decay products were measured in the air of various health centres situated in different districts of the city of Marrakech. Both CR-39 and LR-115 type II solid state nuclear track detectors (SSNTDs) were used. The committed equivalent doses due to the ²¹⁸Po and ²¹⁴Po radon short-lived progeny were evaluated in different tissues of the respiratory tract of doctors, nurses and patients from the inhalation of air inside the studied health centres. Annual effective doses due to radon progeny from the inhalation of air by doctors, nurses and patients inside the studied health centres were evaluated.

NEW FINDINGS ON THE HETEROGENEOUS DOSE RESPONSE CURVE FOR RADON AND LUNG CANCER

Mortazavi SMJ^{1,2}, Taeb S¹, Haghani M¹

¹ Ionizing and Non-ionizing Radiation Protection Research Center (INIRPRC), Shiraz University of Medical Sciences, Shiraz, Iran ² Medical Physics & Medical Engineering Department, Shiraz University of Medical Sciences, Shiraz, Iran

E-mail: mmortazavi@sums.ac.ir

According to the report published by the United Nations Scientific Committee on the Effects of Atomic Radiation (UNSCEAR) in 2000, Ramsar city in northern Iran, has some inhabited areas with the highest known natural background radiation levels in the world [1]. Indoor radon concentration in some regions of high background radiation areas (HBRAs) of Ramsar are up to 31 kBq m^{-3} [2], a concentration that is much higher than the action level recommended by the U.S. Environmental Protection Agency (EPA) (148 Bq m⁻³ or 4 pCi/L). Considering high levels of public exposures to ionizing radiation in the residents of HBRAs of Ramsar, some experts have recently suggested that an effective remedial action program is needed [2]. The 1st report on the induction of adaptive response in the residents of HBRAs was published by our group [3]. We have also previously shown that the highest lung cancer mortality rate in HBRAs of Ramsar was in a district with normal levels of radon while the lowest lung cancer mortality rate was in another district with the highest concentrations of radon in the dwellings [4]. To further investigate the shape of the dose-response curve for lung cancer in HBRAs of Ramsar, we performed a new study in 2014. No excess cancer risk from exposure to terrestrial gamma radiation was found for cancers other than lung. Interestingly, in this new study, there is evidence that lung cancer risk is relatively higher in HBRAs due to higher levels of radon. On the other hand, no increase in overall cancer incidence was found in the residents of HBRAs with regard to radiation levels. We believe that to some extent, this heterogeneous dose response relationship, may be due to the small population size [5-6] that limits the statistical power and the role of the risk factors such as smoking and diet.

- [4] Mortazavi, S.M.J., Ghiassi-Nejad, M., Rezaiean, M., 2005. Cancer risk due to exposure to high levels of natural radon in the inhabitants of Ramsar, Iran. Int. Congr. Ser. 1276, 436e437.
- [5] Mortazavi, S.M.J., Mozdarani, H., 2012. Is it time to shed some light on the black box of health policies regarding the inhabitants of the high background radiation areas of Ramsar? Iran. J. Radiat. Res. 10, 111-116.
- [6] Mortazavi, S.M.J., Mozdarani, H., 2013. Non-linear phenomena in biological findings of the residents of high background radiation areas of Ramsar. Int. J. Radiat. Res.11, 3-9.

^[1] UNSCEAR. Sources and Effects of Ionizing Radiation. United Nations Scientific Committee on the Effects of Atomic Radiation (UNSCEAR); 2000.

^[2] Sohrabi M. World high background natural radiation areas: Need to protect public from radiation exposure. Radiation Measurements. 2013;50(0):166-71.

^[3] Ghiassi-Nejad M, Mortazavi S, Cameron J, Niroomand-Rad A, Karam P. Very high background radiation areas of Ramsar, Iran: preliminary biological studies. Health Physics. 2002;82(1):87.

SIMULTANEOUS MEASUREMENTS OF RADON AND THORON DECAY PRODUCTS IN AIR

Stanislaw Chalupnik

Silesian Centre for Environmental Radioactivity Central Mining Institute, Katowice, Poland

E-mail: schalupnik@gig.eu

Liquid scintillation counting (LSC) is a measuring technique, broadly applied in environmental monitoring of radionuclides. One of the possible applications of LSC is the measurement of radon and thoron decay products. But this method is suitable only for grab sampling.

For long term measurements a different technique can be applied – monitors of potential alpha energy concentration (PAEC) with thermo luminescent detectors (TLD). In these devices, called ALFA-2000 sampling probe, TL detectors (CaSO₄:Dy) are applied for alpha particles counting. Three independent heads are placed over the membrane filter in a dust sampler's microcyclone. Such solution enables simultaneous measurements of PAEC and dust content. Moreover, the information which is stored in TLD chips is the energy of alpha particles, not the number of counted particles. Therefore the readout of TL detector shows directly potential alpha energy, with no dependence on equilibrium factor etc. This technique, which had been used only for radon decay products measurements, was modified by author to allow simultaneous measurements of radon and thoron PAEC.

The LSC method can be used for calibration of portable radon decay products monitors. The LSC method has the advantage to be an absolute one, the TLD method to measure directly the (dose relevant) deposited energy.

ANALYSIS OF SIMULTANEOUS TIME SERIES OF INDOOR AND OUTDOOR RADON CONCENTRATIONS, METEOROLOGICAL AND SEISMIC DATA

Miroslaw Janik¹, Peter Bossew²

¹ National Institute of Radiological Sciences (NIRS), Chiba, Japan ² German Federal Office for Radiation Protection (BfS), Berlin, Germany

E-mail: mirek@fml.nirs.go.jp

It is well known that the temporal evolution of indoor and outdoor radon concentrations show complex patterns, which are partly not easy to interpret. Clearly, for physical reasons, they must be related to possibly variable conditions of radon generation, migration and atmospheric dispersion and accumulation. The aim of this study was to analyse long time series of simultaneously measured indoor and outdoor radon concentrations, together with environmental quantities which may act as control variables of Rn. These are wind speed and direction, precipitation, temperature, dew point, pressure, relative humidity as well as earthquake magnitude. It was examined whether, or to which degree, the periodic (diurnal and seasonal) and non-periodic fluctuations of radon can be related to the ones of the environmental factors.

The study was performed in Chiba, Japan, using two AlphaGUARDs ionization chambers for parallel indoor and outdoor radon concentrations measurements over 4 years. The metrological and seismic data were obtained from the Japan Metrological Agency.

RADON EMISSION RATE AND ANALYSIS OF ITS INFLUENCING PARAMETERS

Thomas Neugebauer, Hans Hingmann, Volker Grimm, Joachim Breckow

Institute of Medical Physics and Radiation Protection (IMPS) University of Applied Sciences (THM), Giessen, Germany

E-mail: thomas.neugebauer@mni.thm.de

The radon emission rate describes the radon characteristics of a building which are defined by structural (tightness of the building envelope) and geological (concentration of radon emitting from the ground) conditions. Therefore, all sources of radon emission into a building are considered, in particular the radon emitted from the ground.

For the determination of radon emission-rate the concentration-decay method according to the VDI guideline 4300-7 (Measurement of the indoor air change rate) and measurement of radon are used.

The procedure of the VDI guideline demands that a tracer gas is injected into the room which will be analyzed. The air change rate will be calculated from the decay of the concentration of the tracer gas over the time. Combined with the recorded data of the radon (in the same room and outdoors) it is possible to calculate the radon emission rate.

Additionally, meteorological parameters like temperature, atmospheric pressure, humidity, precipitation rate, wind speed, and wind direction are recorded and their possible impact on the radon emission rate is analyzed.

Within the frame of the implementation of the Council Directive 2013/59/EURATOM this project is funded by the Ministry of the Environment, Climate Protection, Agriculture and Consumer Protection of Hesse (HMU 32206031).

NUMERICAL MODELLING OF RADON TRANSPORT FROM SOIL TO A HOUSE BASEMENT UNDER VARIABLE WEATHER CONDITIONS

Zakaria Saâdi

Institut de Radioprotection et de Sûreté Nucléaire (IRSN), PRP-DGE/SEDRAN/BRN, Fontenay-aux-Roses, France

E-mail: zakaria.saadi@irsn.fr

In France, radon exposure is the first source of ionizing radiation. To improve evaluations of human exposure, it is necessary to enhance the knowledge on radon transfer from its source (anthropic or natural) to enclosed spaces (dwellings, workplaces, public buildings) or to the environment.

Numerical modelling is necessary to better understand transient phenomena of radon transport from an unsaturated soil to a house basement where high radon levels can be observed. However, only few modelling studies have been conducted in the past to simulate these phenomena under highly fluctuating weather conditions (rainfall, evaporation, atmospheric air pressure and temperature...). These studies were focused on the modelling of indoor air depression and most of them did not account for instantaneous soil moisture variations under dry (evaporation) and wet (rainfall) conditions around the soil/basement interface.

The present work aims to develop a robust and simplified two-dimensional (2D) numerical simulation model by accounting for such variations. The developed model uses the approach of equivalent continuum porous medium (ECM) for modelling radon transport through the cracks at the soil/basement interface. Therefore, effective porosity and permeability have been used in our modelling approach to represent the cracked concrete in the walls blocks and in the slab. This modelling approach has been applied for simulating radon transport into a house basement, considering the presence of an aquifer with a given water-table depth, the effects of rainfall, evaporation, atmospheric air pressure, and house-depression due to human occupation.

Sensitivity analysis of the model parameters (crack thickness, vacuum pressure in basement, soil permeability, water table depth...) has been performed in order to determine the impact of their variations on the radon activity concentration within the indoor air.

TEMPORAL VARIABILITY OF NEAR-GROUND ATMOSPHERIC RADON OVER CENTRAL EUROPE

<u>Miroslaw Zimnoch¹</u>, Paulina Wach¹, Lukasz Chmura^{1,2}, Zbigniew Gorczyca¹, Kazimierz Rozanski¹, Jolanta Godlowska², Jadwiga Mazur³, Krzysztof Kozak³ and Amela Jericevic⁴

¹AGH-University of Science and Technology/Faculty of Physics and Applied Computer Science, Krakow, Poland

² Institute of Meteorology and Water Management, National Research Institute, Krakow, Poland ³ Institute of Nuclear Physics, PAN, Krakow, Poland ⁴ Croatian Civil Aviation Agency, Zagreb, Croatia

E-mail: zimnoch@agh.edu.pl

Concentration of radon (²²²Rn) in the near-ground atmosphere has been measured quasicontinuously from January 2005 to December 2009 at two continental sites in Europe: Heidelberg (south-west Germany) and Krakow (southern Poland). Both stations were equipped with identical radon monitors. The instruments were developed at the Institute of Environmental Physics, University of Heidelberg, Germany [1]. The instruments measure specific activity of ²²²Rn in air through its daughter products. Regular observations of ²²²Rn were supplemented by measurements of surface fluxes of this gas in the Krakow urban area, using two different approaches: (i) night-time ²²²Rn fluxes were derived from measurements of atmospheric ²²²Rn content near the ground, combined with quasi-continuous measurements of the mixing layer height within the planetary boundary layer (PBL) and modelling of vertical ²²²Rn profiles in the atmosphere using a regional transport model, and (ii) point measurements of soil ²²²Rn fluxes were performed using a specially designed exhalation chamber system connected to an AlphaGUARD radon detector.

The measured concentrations of ²²²Rn varied at both sites in a wide range, from less than 2.0 Bqm⁻³ to approximately 40 Bqm⁻³ in Krakow and 35 Bqm⁻³ in Heidelberg. The mean ²²²Rn content in Krakow, when averaged over the entire observation period, was 30% higher than in Heidelberg (5.86±0.09 and 4.50±0.07 Bqm⁻³, respectively). Distinct seasonality of ²²²Rn signal is visible in the obtained time series of ²²²Rn concentration, with higher values recorded generally during late summer and autumn. The surface ²²²Rn fluxes measured in Krakow also revealed a distinct seasonality, with broad maximum observed during summer and early autumn and minimum during the winter. The mean ²²²Rn flux derived from chamber measurements ($50.3 \pm 8.4 \text{ Bqm}^{-2} \text{ h}^{-1}$) agrees very well with the sodar-assisted estimate of this flux ($50.3 \pm 3.4 \text{ Bqm}^{-2} \text{ h}^{-1}$). Systematic observations of ²²²Rn atmospheric concentration, supplemented by measurements of surface ²²²Rn fluxes, allowed a deeper insight into factors controlling spatial and temporal variability of ²²²Rn over central Europe.

^[1] Levin, I., Born, M., Cuntz, M., Langendörfer, U., Mantsch, S., Naegler, T., Schmidt, M., Varlagin, A., Verclas, S., and Vagenbach, D.: Observations of atmospheric variability and soil exhalation rate of radon-222 at a Russian forest site, Tellus B, 54(2002), pp.462–475.

THE SUITABILITY OF AMBIENT GAMMA DOSE RATE AS PREDICTOR OF THE GEOGENIC RADON POTENTIAL

M. Bleher¹, <u>P. Bossew¹</u> (coordination), N. Cernohlawek², G. Cinelli³, B. Dehandschutter⁴, M. Garcia-Talavera⁵, H. Friedmann⁶, V. Gruber², I. Hellmann¹, A. Nishev³, N. da Silva⁷, T. Tollefsen³

 ¹ German Federal Office for Radiation Protection (BfS), Berlin and Munich, Germany
 ² Austrian Agency for Health and Food Safety (AGES), Vienna and Linz, Austria
 ³ European Commission, DG Joint Research Centre (JRC), Institute for Transuranium Elements, Ispra, Italy
 ⁴ Belgian Federal Agency for Nuclear Control (FANC), Brussels, Belgium
 ⁵ Spanish Nuclear Safety Council (CSN), Madrid, Spain

⁶ University of Vienna, Faculty of Physics, Vienna, Austria ⁷ Laboratory of Poços de Caldas, Brazilian Commission for Nuclear Energy (LAPOC/CNEN), Poços de Caldas, Brazil

E-mail: pbossew@bfs.de

Estimating radon prone areas is an important part of radon action plans. In whichever way these areas and the Rn potential as underlying concept are defined, this requires considerable efforts of sampling indoor or soil radon. When spatial coverage or sampling density of such data are insufficient, one would like to be able to estimate such areas at least roughly or in an indicative manner through proxy quantities which are more readily available. One candidate quantity is ambient gamma dose rate whose terrestrial component is partly generated

by radionuclides of the ²³⁸U series, to which also ²²²Rn belongs. Ambient dose rate is easy to survey; in Europe, it is available through the constant operation of national radiation early warning networks, together forming the EURDEP network.

We investigate the suitability of dose rate as predictor of the radon potential or Rn prone areas, using five examples (in alphabetical order): (1) Readings of the *Austrian* Early Warning Network and the "Friedmann" Rn potential; (2) Readings of the *Belgian* Early Warning Network and the radon potential according Belgian definition; (3) Results of a recent regional survey in *Brazil*, consisting of a car-borne dose rate and a residential indoor Rn survey [1]; (4) Readings of the *German* Early Warning Network and measurements of the "Neznal" geogenic Rn potential; and (5) the *Spanish* MARNA survey of ambient dose rate and the Spanish indoor Rn survey [2].

We review existing results, present the data and analysis methods, as well as first results from newly available data. A number of sources of uncertainty in estimation of the terrestrial dose rate component is also addressed

^[1] Projeto Planalto (2009 and 2013): Projeto Planalto Poços de Caldas - Pesquisa Câncer e Radiação Natural, Minas Gerais, Brasil 2004 a 2013; vol I & II.; Ed. Governo de Minas / Secretaria de Estado de Saúde.

^[2] García-Talavera M., García-Pérez A., Rey C. and Ramos L. (2013): Mapping radon-prone areas using γ -radiation dose rate and geological information. J. Radiol. Prot. 33, 605 – 620.

MAPPING RADON AND DEFINING RADON PRONE AREAS: EVALUATION OF POSSIBLE METHODS FOR AUSTRIA

Valeria Gruber¹, Wolfgang Ringer¹, Harry Friedmann²

¹Austrian Agency for Health and Food Safety (AGES), National Radon Centre, Linz, Austria ²University of Vienna, Faculty of Physics, Vienna, Austria

E-mail: valeria.gruber@ages.at

Identifying and defining "radon prone areas" is mandatory for all EU member states according to the new EU BSS [1]. Therefore this subject is currently of interest and discussed by experts in and among the European countries, also in Austria. A workshop on this topic was hosted in Vienna in January 2015 with radon mapping experts from 7 countries to present and discuss methods and strategies.

The current radon map of Austria is based on about 20,000 indoor measurements normalized for a standard situation (radon potential) [2]. At the moment, measurement campaigns are ongoing to increase the indoor radon data, with measurement points selected based on a regular 2x2 km grid, taking geology into account. As these measurements will take several years and radon classification of administrative units will still be afflicted with high uncertainties, this radon mapping activity alone is not sufficient and satisfactory for the implementation of the EU BSS in Austria.

As an outcome of the radon mapping workshop, some ideas for mapping methods and definitions of radon prone areas (as discussed and presented by the experts) are evaluated for their suitability for Austria. Together with indoor radon, additional data should be included to characterize areas regarding radon. The availability of such data and the possibility to use them as input parameters to classify radon areas (e.g. aero-radiometry, geological information, soil permeability etc.) is assessed in co-operation with the Austrian Geological Survey and the EC JRC.

In this contribution some radon mapping methods and definitions of radon prone areas will be evaluated and discussed for Austria, with respect to experiences in other European countries.

Council of the European Union (EU): Council directive 2013/59/Euratom of 5 December 2013 laying down basic safety standards for protection against the dangers arising from exposure to ionising radiation, and repealing directives 89/618/Euratom, 96/29/Euratom and 2003/122/Euratom. Official Journal of the European Union, L 13, Volume 57, p. 1–73, 17 January (2014)

^[2] Friedmann, H.: Final Results of the Austrian radon project. Health Physics, Vol. 89 (4), pp. 339-348 (2005)

MAPPING OF INDOOR RADON AND TERRESTRIAL GAMMA RADIATION LEVELS IN FRANCE: GEOSTATISTICAL MODELING

Ielsch G.¹, Warnery E.^{1,2}, Pouchol C.^{1,2}, Lajaunie C.², Cale E.³, Wackernagel H.²

¹ Institut de Radioprotection et de Sûreté Nucléaire, Bureau d'étude et d'expertise du radon et de modélisation. IRSN, PRP-DGE, SEDRAN, BERAM. BP17, 92262 Fontenay aux Roses Cedex,

France

² Mines ParisTech, Centre de Géosciences, Equipe de Géostatistique, 35 rue Saint Honoré, 77305 Fontainebleau, France

³ Institut de Radioprotection et de Sûreté Nucléaire, Laboratoire de Dosimétrie de l'IRSN. IRSN/LDI. 31 rue de l'Ecluse, 78 294 Croissy Sur Seine Cedex, France.

E-mail: geraldine.ielsch@irsn.fr

In France, natural sources account for most of the population exposure to ionising radiation. Previous studies realized in France by the Institute for Radiological Protection and Nuclear Safety (IRSN) provided maps of arithmetic means of indoor radon concentrations and terrestrial gamma dose rates by district based on measurement results. However, numerous areas were not characterized due to the lack of data. The aim of our work was to obtain more precise estimates of the spatial variability of indoor radon concentration (IRC) on the one hand and indoor terrestrial gamma dose rate (ITGR) on the other hand, by using a more recent and enriched data base and geostatistical modeling.

The study was initially based on measurement results distributed in 17,404 locations for gamma rays and 10,843 locations for radon, covering the whole French territory. Radon data came from a national radon survey beginning in the eighties which was conducted in French dwellings by the IRSN and the French Health Ministry (DGS). ITGR measurements were realized by the IRSN in 2011 and 2012, in French dentist surgeries and veterinary clinics; the results used came from dosimeters which were not exposed to anthropic sources. The ITGR varied between 13 and 349 nSv/h, with an arithmetic mean of 76 nSv/h. The IRC varied between 5 and 4,382 Bq.m⁻³ with an arithmetic mean of 89 Bq.m⁻³.

Firstly, ordinary kriging was performed in order to estimate averaged values on cells of 1x1 km² all over the domain. The second step of the study was to use an auxiliary variable in estimates. Actually, the IRSN achieved in 2010 a mapping of the geological uranium potential (GUP) and the geogenic radon potential (GRP), each classified in 5 categories, of the French geological formations, at the scale 1:1 000 000. The GUP and the GRP, which are exhaustive along the French territory, were used to help in estimating respectively ITGR and IRC. Such approach was possible using multilinear geostatistics and cokriging. Cokriging was performed on 1x1 km² cells all over the domain. The geostatistical models used i) ITGR measurement results and GUP classes and ii) IRC measurement results and GRP classes.

We present and discuss here the maps of ITGR and IRC obtained by different geostatistical models mentioned above. The present work provides more precise indicators on the spatial variability of the French population exposure to natural radioactivity. It provides useful information for mapping radon-prone areas, for the evaluation of the natural radiation background or for epidemiological studies and risk assessment from low dose chronic exposures.

ESTIMATION OF THE GEOGENIC RADON POTENTIAL USING URANIUM CONCENTRATION IN BEDROCK AND SOIL PERMEABILITY DATA, INTEGRATED WITH GEOLOGICAL INFORMATION

<u>Giorgia Cinelli¹</u>, Roberto Braga², Valeria Gruber³, Tore Tollefen¹, Peter Bossew⁴, Marc De Cort¹

¹ European Commission, Joint Research Centre (JRC), Institute for Transuranium Elements (ITU), Nuclear Security Unit, Via Enrico Fermi 2749, 21027 Ispra VA, Italy

² Department of Biological, Geological and Environmental Sciences – Geology Section, University of Bologna, Piazza di Porta San Donato 1, 40126 Bologna, Italy

³ Austrian Agency for Health and Food Safety (AGES), Wieningerstrasse 8, A-4020 Linz, Austria ⁴ German Federal Office for Radiation Protection, Köpenicker Allee 120-130, D-10318 Berlin, Germany

E-mail: giorgia.cinelli@jrc.ec.europa.eu

Areas where the radon concentration in a significant number of buildings is expected to exceed the relevant national reference level shall be identified by Member States, as requested by the new European Directive on Basic Safety Standards [1]. This could be done using direct measurements of indoor radon or indirect quantities, such as soil gas radon and soil permeability, terrestrial gamma dose, geochemical data and geological information. In general these quantities are related to the concept of the geogenic radon potential [2].

We present a study to estimate the geogenic radon potential, hence to identify radon-prone areas, using as input quantities Uranium (U) concentration in bedrock and soil permeability data, integrated with geological information.

The methodological approach consists of the following activities:

- a) Identify, using OneGeology-Europe data, geological units homogenous in U content using lithostratigraphy, petrology and mineralogy knowledge;
- b) Assign U concentration in bedrock value to each geological unit using data from scientific literature;
- c) Estimate the radon potential combining U concentration in bedrock and soil permeability data;
- d) Check the goodness of the method using indoor radon data.

In a first step we apply the method in Austria; data and results are reported.

At the European level the present work represents a preliminary study for the development of some maps planned for the European Atlas of Natural Radiation, which is being developed by the Radioactivity Environmental Monitoring (REM) group of the Joint Research Centre (JRC) of the European Commission. In fact the Atlas should display a map of U concentration geogenic maps based on in bedrock and radon several variables, among which the U concentration in bedrock and soil permeability.

EC (European Commission), 2013. Council Directive 2013/59/Euratom of 5 December 2013 laying down Basic Safety Standards for Protection against the Dangers Arising from Exposure to Ionising Radiation. Available on <u>http://eur-lex.europa.eu/JOHtml.do?uri=OJ:L:2014:013:SOM:EN:HTML</u>

^[2] Gruber, V., Bossew, P., De Cort, M., Tollefsen, T., 2013. The European map of the geogenic radon potential. Journal of Radiological Protection; 33, 51–60.

QA/QC OF RADON MEASUREMENTS IN ACCREDITED LABORATORIES

Sofija Forkapić, Kristina Bikit, Dušan Mrđa, Nataša Todorović, Jan Hansman

Laboratory for Radioactivity and Dose Measurements, Department of Physics, Faculty of Sciences, University of Novi Sad, Novi Sad, Serbia

E-mail: sofija@df.uns.ac.rs

Laboratory for Radioactivity and Dose Measurements at the Faculty of Sciences in Novi Sad has a long tradition in radon measurement with several different methods. As an accredited laboratory it has quality control procedures for monitoring the validity of measurements undertaken in order to meet the requirements specified in ISO/IEC 17025:2006 International Standard. These procedures include replicated tests using the same or different methods, internal QA/QC using certified reference materials, participation in interlaboratory comparison or proficiency-testing programmes and intermediate checks of calibrated equipment. The results of this monitoring for radon measurements performed in our laboratory are presented and analyzed in the paper and might have multiple benefit for other laboratories involved in the process of accreditation as well as to achieve higher precision of radon measurements.

RADON RESEARCH IN POLAND: A REVIEW

Tadeusz A. PRZYLIBSKI

Wrocław University of Technology, Faculty of Geoengineering, Mining and Geology, Division of Geology and Mineral Waters; Wybrzeże S. Wyspiańskiego 27, 50-370 Wrocław, POLAND

E-mail: Tadeusz.Przylibski@pwr.edu.pl

The article presents the most important results of radon research in Poland. Large-scale research, launched in this country in the early 1950s, was originally linked to using radon dissolved in groundwaters in balneotherapy as well as to uranium ore exploration and mining. This early research focused on the area of the Sudetes and nowadays it is also south-western Poland where most radon research is being conducted. This is chiefly due to the geological structure of the Sudetes and the Fore-Sudetic block, which is propitious to radon accumulation in many environments. Radon research in Poland has been developing dynamically since the 1990s. A lot of research teams and centres have been formed, all of them using a variety of methods and advanced measurement equipment enabling research into radon occurrence in all geospheres and all spheres of human activity. The author presents the contribution of Polish science to broadening human knowledge of the geochemistry of radon, particularly of ²²²Rn isotope. The article also presents the ranges and mean values of ²²²Rn activity concentration measured in different environments in Poland including the atmospheric air, the air in buildings and underground hard-coal and copper mines, cave air, the air in underground tourist sites and abandoned uranium mines as well as soil air and groundwaters.

RESULTS OF THE 2015 NATIONAL INDOOR RADON INTERCOMPARISON MEASUREMENTS

<u>Sofija Forkapić¹</u>, Kristina Bikit¹, Vesna Arsić², Jovana Ilić², Gordana Pantelić³, Miloš Živanović³

 ¹ Laboratory for Radioactivity and Dose Measurements, Department of Physics, Faculty of Sciences, University of Novi Sad, Novi Sad, Serbia
 ² Serbian Institute of Occupational Health "Dr Dragomir Karajović", Belgrade, Serbia
 ³ Radiation and Environmental Protection Department, Vinča Institute of Nuclear Science, University of Belgrade, Belgrade, Serbia

E-mail: sofija@df.uns.ac.rs

Results and conclusions of indoor radon interlaboratory comparison in 2015 in Serbia are presented. The participants were three accredited laboratories from Serbia: Serbian Institute of Occupational Health "Dr Dragomir Karajović", Laboratory for Radioactivity and Dose Measurements at the Faculty of Sciences, University of Novi Sad and Radiation and Environmental Protection Department, Vinča Institute of Nuclear Science. The laboratories are practicing the same method for radon measurement using charcoal canisters according to US EPA protocol 520/5-87-005 [1]. Radon is adsorbed onto the charcoal grains and decays to radon short-lived progenies: ²¹⁸Po, ²¹⁴Pb, ²¹⁴Bi, ²¹⁴Po and ²¹⁰Pb. Calibration of detection efficiency was performed using EPA radium standard. Concentrations of radon activity were determined on the basis of the intensity of short-living radon daughters ²¹⁴Bi and ²¹⁴Pb gamma-lines. All 14 charcoal canisters from each laboratory were exposed under the same conditions next to each other in 14 different places in rooms or classrooms on the ground floor. The activities of radon concentrations were measured in all three participating laboratories on HPGe and NaI detectors independently. Each laboratory corrects the results with calibration factor and with adjustment factor obtained from canisters manufacturer. The results of intercomparison were evaluated by using the u-test which was calculated according to the IAEA criteria. Measurements with u-score lower than, or equal to 2.58, are considered acceptable. Good agreement of results proves conformity assessment with standards and also the stability of the performance of the analytical systems in these laboratories. Limitations, but also advantages and possibilities of application of this method for human exposure to radon estimation are discussed in this paper.

[1] Grey DJ, Windham ST, EERF Standard Operating Procedures for Radon-222 Measurement Using Charcoal Canisters, EPA 520/5-87-005, (1987).

METROLOGICAL ASPECTS OF INTERNATIONAL INTERCOMPARISON OF PASSIVE RADON DETECTORS UNDER FIELD CONDITIONS AT MARIE CURIE TUNNEL IN LURISIA (ITALY)

<u>F. Cardellini¹</u>, E. Chiaberto², L. Garlati³, D. Giuffrida⁴, M. Magnoni², G. Minchillo⁵, A. Prandstatter², E. Serena², R. Trevisi⁶, R. Tripodi², M. Veschetti⁶

¹ ENEA/INMRI, Rome, Italy ² ARPA Piemonte, Ivrea, Italy ³ Politecnico di Milano, Milano, Italy ⁴ FANR-Federal Authority for Nuclear Regulation (FANR), Abu Dhabi, United Arab Emirates ⁵ Joint Research Centre, Ispra, Italy ⁶ INAIL - Research Sector/DiMEILA, Monteporzio Catone, Italy

E-mail: francesco.cardellini@enea.it

In recent years a lot of radon intercomparison exercises has been held; mostly they took place in "radon chambers", in controlled conditions of temperature, humidity and radon concentration.

In 2014 an intercomparison under field conditions at Marie Curie tunnel (Lurisia, Piedmont - Italy) has been held to give to radon laboratories the possibility to test their passive systems under field conditions, which are less controlled and much more challenging.

The radon values in the tunnel were measured with six radon active monitors: 3 Tesys MR1-PLUS, based on a scintillation cell, and 3 Alphaguard (Saphymo), based on a ionisation chamber. All the monitors were previously calibrated at ENEA/INMRI facilities by comparison with reference monitors.

In the present paper a synthesis of the metrological aspects of the monitors calibration is given, with particular attention to:

- the Radon Reference Measuring System (RnRMS) operating at ENEA/INMRI,
- the calibration procedure;
- the quality control system;
- the technical featured of radon active monitors used;
- the dependence of monitors response upon ambient conditions.

In the Radon Reference Measuring System at ENEA/INMRI, a reference atmosphere is achieved by transferring radon gas from a standard radium solution in a vessel with a volume of 112 litres. Two different ENEA/INMRI radon monitors (one MR1-PLUS s/n 50 and one Alphaguard s/n EF1613) have been calibrated with respect to this radon reference atmosphere in independent experiments. The calibration is validated in further experiments using radon sources provided by the Czech Metrological Institute in ENEA/INMRI 1 m³ radon chamber. About quality control, the two types of active monitors were exposed together in a series of n. 25 experiments and their responses were found on average exactly the same, but with a standard deviation of 1.5 % along the series of measurements. This also corresponds to the limit of precision of the instruments. Dependence of monitors response upon ambient conditions was checked in several experiments and turned out that the most relevant parameter is air density, i.e. P/T. In particular the sensitivity of Alphaguard increases with air density while that for MR1-PLUS decreases. These results allowed to define the correction factors. Generally the calibration of the monitors are carried out at 22°C and 1000 mbar while in Marie Curie tunnel the temperature was 9°C and pressure 930 mbar. So, the correction related to air density effect was considerable. Average difference between Alphaguard and MR1 recording in the tunnel was about 5% and was reduced to less than 1% after correction.

MEASUREMENT OF ²³⁸U AND ²³²TH IN PETROL, GAS-OIL AND LUBRICANT SAMPLES AND RADON AND THORON IN PETROL AND GAS-OIL EXHAUST FUMES BY USING NUCLEAR TRACK DETECTORS. RADIATION DOSES TO MECHANIC WORKERS

A. Talbi, A. Mortassim, M.A. Misdaq

Nuclear Physics and Techniques Laboratory, Faculty of Sciences Semlalia, BP.2390, University of Cadi Ayyad, Marrakech, Morocco (URAC-15 Research Unit Associated to the CNRST, Rabat, Morocco)

E.mail: misdaq@uca.ma

Workers in repair shops of vehicles (cars, buses, trucks...) clean carburetors, check fuel distribution and make oil change and greasing. These workers are also exposed to exhaust fumes when controlling vehicle engines in motion. To explore the exposure pathway of ²³⁸U and ²³²Th and its decay products to the skin of mechanic workers, these radionuclides were measured inside petrol, gas-oil and lubricant material samples by means of CR-39 and LR-115 type II solid state nuclear track detectors (SSNTDs), and corresponding annual committed equivalent doses to skin were determined. The maximum total equivalent effective dose to skin due to the ²³⁸U and ²³²Th series from the application of different petrol, gas-oil, and lubricant samples by mechanic workers was found equal to 1.2 mSv y-1cm-2. Accordingly, to assess radiation doses due to radon short-lived progeny from the inhalation of exhaust fumes by mechanic workers, concentrations of these radionuclides were measured in petrol and gas-oil exhaust fumes by evaluating mean critical angles of etching of the CR-39 and LR-115 type II SSNTDs for alpha particles emitted by the radon and thoron decay series. Committed effective doses due to ²¹⁸Po and ²¹⁴Po short-lived radon decay products from the inhalation of petrol and gas-oil exhaust fumes by workers were evaluated. A maximum value of 3.66 mSv y-1 due to radon short-lived decay products from the inhalation of gas-oil exhaust fumes by mechanic workers was found which is within the (3-10 mSv y-1) dose limit interval for workers.

MEASUREMENT OF RADON EXHALATION RATE, NATURAL RADIOACTIVITY AND RADIATION HAZARD ASSESSMENT IN SOIL SAMPLES FROM THE SURROUNDING AREA OF KASIMPUR THERMAL POWER PLANT KASIMPUR (U.P.), INDIA.

<u>Anil Sharma^{1, 2*}</u>, Ajay Kumar Mahur³, R G. Sonkawade⁴, A.C.Sharma²

 ¹ School of Physical Science, B.B.A. University Lucknow-226 025-India
 ² University School of Basic and Applied Sciences, Guru Gobind Singh Indraprastha University New Delhi-110403 India
 ³ Department of Applied Science, Vivekananda College of Technology and Management Aligarh-202001 India
 ⁴ Department of Physics, Shivaji University, Kolhapur-416004, Maharashtra, India

E-mail: anilsharma_22@rediffmail.com

Coal fired thermal power stations; large amount of fly ash is produced after burning of coal. Fly ash is spread and distributed in the surrounding area by air and may be deposited on the soil of the region surrounding the power plant. Coal contains increased levels of these radionuclides and fly ash may increase the radioactivity in the soil around the power plant. Radon atoms entering into the pore space from the mineral grain are transported by diffusion and advection through this space until they in turn decay or are released into the atmosphere. In the present study soil samples were collected from the region around a Kasimpur Thermal Power Plant, Kasimpur, Aligarh (U.P.). Radon activity, radon surface exhalation and mass exhalation rates were measured using "sealed can technique" using LR 115-type II nuclear track detectors. Radon activities vary from 92.9 to 556.8 Bq m⁻³ with mean value of 279.8 Bq m⁻³. Surface exhalation rates (E_X) in these samples are found to vary from 33.4 to 200.2 mBq m⁻² h⁻¹ with an average value of 100.5 mBq m⁻² h⁻¹ whereas, mass exhalation rates (E_M) vary from 1.2 to 7.7 mBq kg⁻¹ h⁻¹ with an average value of 3.8 mBq kg⁻¹ h⁻¹. Activity concentrations of radionuclides were measured in these samples by using a low level NaI (Tl) based gamma ray spectrometer. Activity concentrations of 226 Ra 232 Th and 40 K vary from 12 to 49 Bq kg⁻¹, 24 to 49 Bq kg⁻¹ and 135 to 546 Bq kg⁻¹ with overall mean values of 30.3 Bq kg⁻¹, 38.5 Bq kg⁻¹ and 317.8 Bq kg⁻¹ respectively. Radium equivalent activity has been found to vary from 80.0 to 143.7 Bq kg⁻¹ with an average value of 109.7 Bq kg⁻¹. Absorbed dose rate varies from 36.1 to 66.4 nGy h⁻¹ with an average value of 50.4 nGy h⁻¹ and corresponding outdoor annual effective dose varies from 0.044 to 0.081 mSv with an average value of 0.061 mSv. Values of external and internal hazard index Hex, Hin in this study vary from 0.21 to 0.38 and 0.27 to 0.50 with an average value of 0.29 and 0.37 respectively.

The results will be discussed in light of various factors.

[1] Tanner, A.B., 1980. Radon migration in the ground: a supplementary review. In: Gesell, T.F., Lowder, W.M. (Eds.), Natural Radiation Environment III, vol. 1. pp. 5–56 (CONF-780422).

CRITICAL ASPECTS OF THE RADON REMEDIATION IN SCHOOLS IN SOUTH ITALY

<u>F. Leonardi¹</u>, R. Trevisi¹, T. Tunno², A.P. Caricato², M. Fernandez², S. Tonnarini¹, M. Veschetti¹, G. Zannoni³

¹DiMEILA, INAIL (Italian National Workers Compensation Authority) -Research Sector-, Monteporzio Catone (Rome), Italy ²Department of Physics, University of Salento, Lecce, Italy ³Department of Architecture, University of Ferrara, Ferrara, Italy

E-mail: f.leonardi@inail.it

The monitoring of 438 school buildings in the province of Lecce (Puglia region, South Italy), carried out as a part of a measurement campaign, showed an average radon concentration of 215 ± 20 Bq/m³ [1], much higher than the one estimated for the Puglia region (52 ± 2 Bq/m³). The data analysis highlighted that 7% of schools required remedial actions. To this end, a plan of remedial actions has been designed and realized.

The remediation plan included a radiometric protocol, consisting in:

- pre-remediation measures (six-month monitoring by SSNTD) to identify frequently occupied spaces with high indoor radon levels;
- short-term measurement, before and after remediation actions, by electret dosimeters;
- post-remediation measures (one year monitoring by SSNTD) to verify the effectiveness of the remedial actions.

In the framework of the remediation plan, several technical documents were prepared to support a training programme addressed to municipal technicians.

Most of the mitigation actions consisted in active soil depressurization (ASD), which mechanically creates suction in the soil beneath the building foundation by means of vertical and/or horizontal piping. In most cases radon level reductions have been in the order of 65-85%.

To optimize remedial actions, the authors paid special attention to:

- economic evaluations, in terms of a more effective use of ON–OFF operating cycles. The longest is the time need to reach radon reference level, the longest could be the off-time of fan and energy saving, and vice-versa;
- suction system management, that means maintenance work for the continuous efficiency of the plants. In fact, with the remediation plant in operation, periodic measurements have suggested that an increase in the radon levels may be due to a decay of fan performances (mainly due to the presence of dust, dirt and moisture). This lead to a difficulty to ensure an adequate protection of workers and people in a public building (such as school) over time. The identification of a trained person in charge to periodically check the good working of the system allow to guarantee a long-term protection from radon exposure.

^[1] Trevisi, R., Leonardi, F., Simeoni, C., Tonnarini, S. and Veschetti, M. Indoor radon levels in schools of South-East Italy. Journal of Environmental Radioactivity. **112**, 160-164 (2012).

EXTREMELY HIGH RADON ACTIVITY CONCENTRATION IN TWO ADITS OF ABANDONED URANIUM MINE 'PODGÓRZE' IN KOWARY

Lidia Fijałkowska-Lichwa¹, Tadeusz A. Przylibski²

¹ Wrocław University of Technology/Faculty of Civil Engineering, Wrocław, Poland ² Wrocław University of Technology /Faculty of Geoengineering, Mining and Geology, Wrocław, Poland

E-mail: lidia.fijalkowska-lichwa@pwr.edu.pl

Based on continuous measurements conducted between 17 April and 16 September 2011 radon activity concentrations changes in different periods of time (hour, day, month, half-year) along two adits No. 19a and No. 19 of abandoned uranium mine 'Podgórze' in Kowary, were studied. Related to registered radon activity concentrations values also the risk of exposure to increased ionizing radiation for two groups of people who spend time inside, either for work or leisure, was assessed.

The adits in Kowary had been chosen due to presence in their interior the highest values of ²²²Rn activity concentrations documented in Poland. They also meet the criteria for a radiation hazard workplace set by Polish law [3].

The highest values of ²²²Rn activity concentrations were noted in the object at a time when it was open to visitors, guides and other support staff. The average value of radon activity concentrations regardless of the time stayed in the range of $350 - 400 \text{ kBq} \cdot \text{m}^{-3}$. These values were considerably higher than the allowable threshold limit of 0.5 kBq·m⁻³ – 1.5 kBq·m⁻³ recommended for such underground workplaces by international organizations [1, 2].

Confirmed that the selected adits in Kowary are so far the only known underground facilities in Poland, in which the maximum values of radon activity concentrations excess one million $Bq\cdot m^{-3}$. Recorded values of radon activity concentrations were very stable, low and irregular variables throughout the day, practically every hour and month of semi-continuous measurement cycle. The changes only by two periods of activating mechanical ventilation system for 7 hours between 7 a.m. and 14 p.m. and between 19 p.m. and 2 a.m. in April and in September, were determined. However, the rapid increase of ²²²Rn activity concentration value to over 800 kBq·m⁻³ occurred after 3 – 4 hours after its deactivating. The highest exposure to ionizing radiation from radon and its progeny should be expected in investigated facilities in Kowary all the year. The effective radiation dose allowed for employees (20 mSv/year) was exceeded several times after a month's work and dose allowed for member of the public (1 mSv/year) was exceeded after a one hour spent inside the tourist adit No. 19a [4].

Due to the most unfavourable working conditions in terms of radiation protection manager decided to close this facility for visitors.

^[1] IAEA; Radiation Protection against Radon in Workplaces other than Mines. Safety Reports Series No. 33, (2003).

^[2] ICRP; Protection against Radon-222 at home and at work. Publication No. 65, (1993).

^[3] Law of 29 November 2000; Atomic Law (Journal of Law 2007, No. 42, p. 276 with later changes). [in Polish][4] Regulation of the Council of Ministers of 18 January 2005 on limit doses of ionizing radiation (Journal of Law 2000, No. 20, p. 168). [in Polish]

RECONSTRUCTION OF NATIONAL DISTRIBUTION OF INDOOR RADON CONCENTRATION IN RUSSIA

Georgy Malinovsky, Ilia Yarmoshenko, Aleksey Vasilyev, Michael Zhukovsky

Institute of Industrial Ecology, Ekaterinburg, Russia

E-mail: georgy@ecko.uran.ru

The aim of our analysis is reconstruction of distribution as well as estimation arithmetic average of indoor radon concentration in Russia using the data of 4-DOZ Report published under supervision of governmental body Rospotrebnadzor. These annual reports summarize results of radiation measurements in 83 regions of Russian Federation. Within the regional radiation measurement programs, most of the regions conducted measurements of indoor radon equivalent equilibrium concentration (ECC) or radon gas concentration. Annual summary 4-DOZ Report includes the average indoor radon ECC and the number of measurements by regions and by three main types of houses: wooden, one-storey non-wooden, and multi-storey non-wooden houses. All-Russian model sample can be generated by integration of sub-samples created using results of each annual regional program of indoor radon measurements in the each type of buildings (quasi-surveys). Arithmetic mean for each quasi-survey was obtained from the 4-DOZ annual reports. The value of geometric standard deviation (GSD) was chosen depending on the number of measurements in each quasi-survey. The number of generated values of radon concentrations in the sub-samples was normalized by population of the region and the number of measurements in the frame of regional program of indoor radon measurements.

By results of indoor radon concentration distribution reconstruction, all-Russian average indoor ECC of radon isotopes is 24 Bq/m³. Obtained value of GSD=2.9 reflects both the dispersion of reported average values and model dispersion of indoor radon concentration in the regions. Average indoor radon ECC by region ranges from 8 to 106 Bq/m³. The 90-th percentile of the distribution is reached at indoor radon ECC 54 Bq/m³.

The quality of data on indoor radon collected by regional departments of Rospotrebnadzor of Russia require special consideration with regard to applicability for the reconstruction of national distribution of indoor radon concentration. The weak points that diminish the reliability of data are absence of common rigorous requirements on inclusion of the dwellings to annual regional radon measurements program; application of short term indoor radon measurements; absence of information on dispersion of indoor radon ECC in annual reports.

Despite the high uncertainty, reconstructed percentiles of indoor radon concentration distribution can be applied to preliminary consideration of strategy of protection of population of Russia against indoor radon. At the same time, it cannot be a surrogate of the conventional national indoor radon survey. Reliable estimates of national average indoor radon concentration and pattern of distribution should be obtained by means of survey which is based on measurements on indoor radon concentration in a representative sample of dwellings using unified, preferably long term measurements technique.

(Project 15-IIE-01)

MEASUREMENTS OF EQUILIBRIUM FACTOR FOR RADON, THORON AND THEIR PROGENY IN THE INDOOR ENVIRONMENT OF UTTARKASHI, GARHWAL HIMALAYA

<u>Mukesh Prasad</u>¹, Mukesh Rawat¹, Anoop Dangwal¹, G.S. Gusain, Rosaline Mishra² and R.C. Ramola¹

¹ Institution/H.N.B. Garhwal University Campus Badshahi Thaul Tehri Garhwal-249 199, India ² Institution/Radiological Physics and Advisory Division, Bhabha Atomic Research Centre, Mumbai-400 085, India

E-mail: bijalwanmukesh111@gmail.com

The measurements of Radon, thoron and their progeny concentrations have been carried out in the dwellings of Uttarkashi district of Uttarakhand Himalaya; India using cellulose nitrate LR-115 detector based Pin-hole dosimeter and DRPS/DTPS techniques. By using the concentrations of radon, thoron and their progenies equilibrium factors for radon and thoron and their progenies were calculated. The average values of equilibrium factor for radon and its progeny have been found 0.40, 0.22, 0.31 and 0.22 for rainy, autumn, winter and summer seasons respectively while for thoron and its progeny the average values of equilibrium factor have been found 0.04, 0.08, 0.09 and 0.05 for rainy, autumn, winter and summer respectively. In most of the houses, equilibrium factor for radon and its progeny has been observed below the worldwide value (0.4) of equilibrium factor for radon and its progeny.

The detailed discussion of the measurement techniques and the explanation for the results obtained is given in the paper.

INDOOR RADON LEVELS IN DIFFERENT TYPES OF ROOMS AND BUILDING MATERIALS

Abd Elmoniem A. Elzain^{1, 2}

¹Department of Physics, University of Kassala, Kassala, P.O.Box: 266, Sudan ²Department of Physics, College of Science & Art, Qassim University, Oklat Al- Skoor, P.O.Box: 111, Saudi Arabia

E-mail: <u>Abdelmoniem1@yahoo.com</u>

In this study measurements of indoor radon concentration has been carried out in different types of rooms and building materials in a number of 272 measurements in Southern Gezira Locality in the central part of Sudan. in the present study, the indoor radon concentration has been calculated by using CR-39 solid state nuclear track detectors SSNTDs. The radon concentration levels varied from 42 ± 4 Bq.m⁻³ in bed room to 110 ± 9 Bq.m⁻³ in kitchens with an average value of 77 ± 7 Bq.m⁻³. The concentration values were studied due to the type of building material of the sampling location. From this study we found that mud material constitute the maximum value of 106 ± 8 Bq.m⁻³, while red brick mixed with cement materials showed the minimum value of 66 ± 7 Bq.m⁻³. Present indoor radon concentration values are far below than the radon action level (200- 600) Bq.m⁻³ as recommended by ICRP , higher than the world-wide, population weighted, average radon of 40 Bq.m⁻³ as reported by UNSCEAR.

^[1] United Nations Scientific Committee on the Effects of Atomic Radiation (UNSCEAR), Sources and Effects of Ionizing Radiation, Vol. I Annex A: Dose Assessment Methodologies, United Nations, New York, 2000

^[2] International Commission on Radiological Protection. Protection against radon at home and work. ICRP Publication 65. Ann. ICRP 23. 1993.

^[3] Abd Elmoniem A. Elzain, Indoor Radon - 222 Concentrations in some Cities in Kassala State, Eastern Sudan; . Proceedings of the 2011 International AARST Symposium,16-19 October, Orlando, Florida , (2014), vol.(2): pp.71-84.

^[4] Abd-Elmoniem A. Elzain, A Study of Indoor Radon Levels and Radon Effective Dose in Dwellings of Some Cities of Gezira State in Sudan; . Nuclear Technology and Radiation Protection, (2014), 29(4), 307-312.

A PRELIMINARY SURVEY OF OUTDOOR RADON CONCENTRATION IN CHINA

<u>Wu Qifan¹</u>, Wang Chunhong²

¹Dept. of Engineering Physics of Tsinghua Univ,Beijing 100084,China ² China Institute of Atomic Energy, P.O.Box 275(24), Beijing102413

E-mail: wuqifan@tsinghua.edu.cn

A nation-wide survey of outdoor radon concentration in China has been sponsored by the Department of Nuclear Safety Management of Ministry of Environment Protection to evaluate the environmental outdoor radon level in 2014. The program was conducted in 33 provincial cities in China in January 2014. Cr-39 passive-type solid-state nuclear track detectors were used in this survey. Each surveyed city was instructed to install 7 detectors, five located in urban areas and two in the suburb. In order to observe seasonal variability and calculate outdoor annual mean Rn concentration, the Rn detectors were retrieved and replaced every three months over the one-year period by the environment radiation monitoring unit of the city. All the quarterly retrieved detectors from 33 cities were collectively etched and the etch-pits were counted in the same conditions for the quality control purpose.

Fig. 1 shows the histogram of outdoor Rn concentrations in the first quarter of 2014 obtained from the 33 cities. The Rn concentrations from Shanghai, Jinan and Nanjing are lower than the detection limit of the Rn monitor for Rn measurement, while the data from the other three cities, or Changchun, Lasha and Shenzhen is unavailable because of time delay in Rn detector shipment or other technical issues. The outdoor mean Rn concentration in China was 15.07 ± 4.51 Bq/m3, ranging from 5.0 Bq/m³ to 21.5 Bq/m³. The result was slightly higher than 14 Bq/m3, reported previously [1]. As a whole the result from most of the cities was similar to the previous value measured in the same city. However, the result from some cities, such as Fuzhou, was quite different [2, 3]. The previous data mostly were measured 20 years ago. The difference may be resulted from the city development as well as from the changes in the number and location of the observatories. The survey program will be completed in May of this year. The results will be presented in the conference.

The authors would like to acknowledge the Ministry of Environment Protection for the financial support, and the 33 provincial environment radiation monitoring units for their contributions. We would like to thank Mr. Pan Ziqiang and Mr. Liu Senlin for their technical supervision. Finally, we also thank Mr. Zhou Weihai for his technical support.

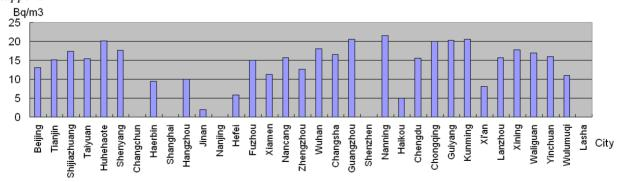


Fig. 1. Histogram of outdoor Rn concentrations in the first quarter of 2014 in China

[3] T. lida and Y. lkebe: Continuos Measurements of Outdoor Radon Concentrations at Various Locations in East Asia, Environment International, 22(1996) Suppl. I, pp. S139-Sl47.

^[1] Pan Ziqiang, Liu Senlin etal. : Radiation Level in China, China Atomic Energy Publishing and Media Co.,Ltd (2011), pp.21-23.

^[2] Pan Ziqiang : Exposure Resulted from Radon and its Decay Products in Air in China. Radiation Protection (in Chinese), 23 (2003)3, pp.129-137.

RADIOACTIVITY LEVEL IN A URANIUM MINE AREA, CHINA AND ITS RADIOLOGICAL IMPLICATIONS TO WORKERS

<u>Wang Jin¹</u>*, Liu Juan¹, Chen Yongheng¹*, Song Gang¹, Chen Diyun¹, Qi Jianying², Wang Chunlin³

 ¹ Guangzhou University, Guangdong Provincial Key Laboratory of Radionuclides Pollution Control and Resources, Guangzhou 510006, China
 ² Guangdong Provincial Academy of Environmental Science, Research Center for Environmental Science, Guangzhou 510045, China
 ³ Ministry of Environmental Protection, South China Institute of Environmental Science, Guangzhou 510655, China

E-mail: wangjin200726@hotmail.com; chenyong_heng@163.com

The uranium industry in China develops in a boom in current years as a result of expanding nuclear energy^[1]. Consequently, there is increasing attention on the environmental problems as well as workers' health in the uranium industry. With attempt to investigate the radioactivity level and its influencing range, media scale in situ measurements of gamma dose rate exposure in a uranium mining/milling area in Guangdong province, China were conducted. The measurement sites covered miming area, milling area, uranium tailings area and downstream area. A variety of objects in these area including raw uranium ore, fine ore, soil, processing water, wastewater, tailing mud, etc were selected to be measured. The gamma dose rate levels ranged 0.56-34.44 µSv/h with arithmetic mean of 19.23 µSv/h, 0.47-22.77 µSv/h with arithmetic mean of 6.97 µSv/h, 0.52–42.04 µSv/h with arithmetic mean of 17.63 µSv/h and 0.31–4.20 µSv/h with arithmetic mean of 0.96 µSv/h, respectively, for mining area, milling area, uranium tailings area and downstream area. Meanwhile, four soil profiles (1 m in depth) with different distance from uranium tailings were sampled and measured by gamma spectrometer to obtain the activity concentration data of ²³⁸U, ²³²Th and ⁴⁰K. Then, absorbed dose rates calculated based on concentrations of these radionuclides were compared with the gamma dose rate measured in situ, to understand the contributions of these radionuclides to the absorbed dose rates. The annual effective dose and its radiological hazards for the local workers were subsequently indicated.

Acknowledgments: This project was co-supported by National Natural Science Foundation of China (No. 40930743, 41203002 and 41303007), Guangdong Provincial Natural Science Foundation (S2012040007114 and S2012040007010), Guangzhou Education Bureau (2012A026 and 1201431072)

^[1] Wang J., Liu J., Li H.C., Song G., Chen Y.H., Xiao T.F., Qi J.Y., Zhu L. :Surface Water Contamination by Uranium Mining/milling Activities in Northern Guangdong Province, China;. *Clean - Soil, Air, Water* 40 (2012) 12, pp. 1357-1363.

RADON CONCENTRATIONS AND CO₂ EFFLUXES IN MUD VOLCANOES IN SICILY: A PILOT STUDY

<u>Giuseppina Immé^{1,2}</u>, Roberto Catalano^{1,2}, Pietro Di Mauro², Gabriella Mangano¹

¹ University of Catania, Department of Physics and Astronomy, Catania, Italy ² National Institute for Nuclear Physics, Division of Catania, Catania, Italy

E-mail: josette.imme@ct.infn.it

We report the results of a first attempt to monitor the ²²²Rn emissions from bubbling mud volcanoes of Paternò (Sicily, Italy), by means of solid state nuclear track detectors, CR-39 type, and active devices for continuous monitoring. In particular, ²²²Rn activity concentrations in soil are correlated with carbon dioxide effluxes, which represents the major contributor to gaseous emissions in this area, in order to investigate about their possible application for geodynamic processes study at the Mt. Etna volcano. Radiometric characterization of soil and water samples are carried out by means of γ -ray spectrometry and liquid scintillation analysis on the basis of samples collected in the whole area. Possible connections between shallow environmental conditions (pressure, temperature) and ²²²Rn emission from the mud volcano are explored too.

This pilot study opened up new questions for future analysis. Limits and potentialities of the method are currently under investigation in order to develop a well-established procedure to be applied in the study of the other mud volcanoes of Sicily.

INTERNATIONAL INTERCOMPARISON MEASUREMENT OF SOIL GAS RADON CONCENTRATION, SERBIA, NISKA BANJA, 2014

Matej Neznal¹, Martin Neznal¹, Dragan Alavantic², Zora S. Zunic²

¹ RADON v.o.s., Prague, Czech Republic ² Vinca Institute, University of Belgrade, Belgrade, Serbia

E-mail: matej@radon.eu

The presentation is focused on the results of the international intercomparison measurement of soil gas radon concentration, which was held in Niska Banja, Serbia, in May, 2014, as a part of the Second East European Radon Symposium (SEERAS). It describes also the results of the previous survey realized in October, 2013, with the goal to find the most suitable area for the intercomparison.

The test site was chosen after detailed soil gas radon concentration measurements, including repeated sampling in various grids and depths. Due to such detailed measurements, relatively detailed information about spatial variability, temporal changes and variation with depth was available.

The intercomparison measurement was attended by participants representing 12 different institutions. As the intercomparison was anonymous, all data are reported using participants' codes. Spectrum of sampling and measuring techniques, which were tested during the intercomparison, was large, and the volume of collected soil gas samples was also very variable. The intercomparison measurement was performed under unexpected extreme conditions, because long and heavy rains before the intercomparison caused floods in the vicinity of Niska Banja and influenced substantially the soil properties at the test site, including permeability, effective porosity and water saturation. Such conditions caused serious problems with soil gas sampling and participants representing two institutions decided not to report their results.

Measured values are not reported against a standard or reference measurement, because field intercomparison measurements are not intended to be used as an intercalibration of methods and instruments. Participants' results are compared to each other and an indication of the collective precision and deviations can be obtained. Data reported by different participants and the variability of results are discussed. Most common errors and failures connected with soil gas radon concentration measurements including soil gas sampling, not only under extreme conditions, are described.

The intercomparison served as a good occasion for every participant to test his own equipment. Regardless of the extreme conditions during the intercomparison, the experiences confirmed the necessity of the preparation and detailed measurements at the test site before the intercomparison.

THORON-SCOUT: THE FIRST DIFFUSION-BASED ACTIVE RADON AND THORON MONITOR FOR LONG - TERM MEASUREMENTS IN BUILDINGS

T. Streil, V. Oeser, G. Horak, M. Duzynski and W. Wagner

SARAD GmbH, Wiesbadener Strasse 10, 01159 Dresden, Germany

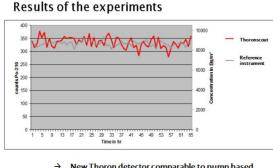
E-mail: streil@sarad.de

The chemical element Radon has two radiological important isotopes which occur in nature: ²²²Rn (nat. frac. 90%; commonly simply Radon) and ²²⁰Rn (9%; usually called Thoron). Both Radon isotopes and their short-lived progeny are members of natural radioactive decay series. While being the rarest noble gas, Radon is a hazardous constituent of airborne due to its radioactivity. Airborne concentrations of Radon and its short-lived progeny are, therefore, of high interest due to their potential for deposition in the lung. Subsequent irradiation and damage of lung tissue, mainly by energetic alpha particles from radioactive decay of ²¹⁸Po and ²¹⁴Po, may induce considerable health risk.

Radon is continuously produced by the decay of natural Radium being a progeny of the natural radioactive isotope 238 U while Thoron belongs to the radioactive decay series of natural 232 Th. In contrast to Radon, substantially less Thoron reaches the breathing zone because of its much shorter half-life (56 s) compared with that of Radon (3.8 d).

Taking into account the natural fraction in earth crust, half-lifes of ²³⁸U and ²³²Th local geological (or technical) accumulation etc., general health risk of Radon and Thoron may be comparable.

The new Thoron Scout is a real novelty worldwide. The instrument allows the simultaneous measurement of Radon (Rn222) and Thoron (Rn220) based on a diffusion type measurement chamber. The required fast exchange rate of sampled air is realized by a highly permeable chamber placed outside the instruments enclosure. The relative Thoron sensitivity is comparable with the one of pump based instruments. The modified measurement chamber has been derived from the Radon-Scout while the electronics come from the RTM1688-2. That means, more than 2000 data records including a complete alpha spectrum can be stored. Of course, sensors for barometric pressure, temperature and humidity are integrated too. The Thoron Scout offers a larger Display compared with the Radon Scout. The replaceable batteries allow an autonomous operation of approximately one month. It is possible to operate the unit by mains power resulting in unlimited sampling periods. There is also a switch output which can be used for alert purposes or to control ventilation equipment.



New Thoron detector comparable to pump based reference instrument

THORON IN MODERN CLAY CONSTRUCTIONS - A CASE STUDY

Christine Däumling¹, <u>Bernd Hoffmann</u>², Volkmar Schmidt²

¹ Federal Environment Agency, Berlin, Germany ² Federal Office for Radiation Protection, Berlin, Germany

E-mail: <u>bhoffmann@bfs.de</u>

In the previous years, modern clay constructions were widely promoted for providing healthy indoor climate for their moisture and temperature buffering properties as well as for being ecological and sustainable. It is also well known that clay shows a high emanation rate for radon and thoron compared to typical buildings materials like concretes and bricks. Combined with energy saving measures like air tight windows and roofs, enhanced indoor radon and thoron concentrations were expected, but not widely proofed. After reports in German online-media about thoron emissions and high thoron decay product concentrations in a single clay building, the clay industry as well as customers asked the authorities about the relevance of thoron in such buildings and about the necessity for regulations.

The refurbishment with ecological building materials of an old farmhouse gave the opportunity for a case study. Located in a region with low radon soil gas concentration in the northern part of Germany, the influence of the building materials in this farmhouse should be more prominent. As part of measurements of the general indoor air quality (IAQ), especially of the VOC concentrations and air exchange rates, radon and thoron and their decay products (attached and unattached) were measured time-resolved during two periods in summer and winter. Additionally, long time integrated radon measurements were performed and the activity concentration of natural nuclides of the used building materials were determined.

The potential alpha energy concentration (PAEC) of thoron (average of more than 220 nJ/m³) was considerably higher than the PAEC of radon (around 90 nJ/m³), indicating – together with elevated thoron gas concentration measured directly at the wall surface – a notable thoron exhalation rate from clay. On the other hand, the thorium concentration of the used clays was remarkable low, in the region of only 20 Bq/kg. The dynamic of the measured radon and thoron concentrations challenges the results of simultaneous performed spot and integrating measurements for IAQ.

In this house, thoron leads to a small but notable dose for the inhabitants. A possible restriction on the thorium concentration of clay used for indoor building materials is a necessary but not a sufficient step. Carefully designed ventilation measures are needed to reduce the exposure.

VARIANCE OF RESIDENTIAL INDOOR RADON CONCENTRATIONS: REVIEW AND MODELLING STUDY

Ilia Yarmoshenko¹, <u>Aleksey Vasilyev¹</u>, Georgy Malinovsky¹, Alexandra Onischenko¹, Peter Bossew², Zora S. Žunić³

¹ Institute of Industrial Ecology, Ekaterinburg, Russia ² German Federal Office for Radiation Protection (BfS), Berlin, Germany ³ Institute of Nuclear Sciences "Vinca", University of Belgrade, Serbia

E-mail: ivy@ecko.uran.ru

Being able to predict the distribution of radon quantities is essential for planning surveys. The reason is that estimating a statistic within a spatial unit (municipality, grid cell, etc.), such as the mean or an exceedance probability with reasonable precision requires a certain minimal number of samples. The number of samples, estimated by anticipating a distribution, is a centrally important input to the design of a sampling survey. In many cases, it has been noted that the indoor radon concentration within the surveyed territory can be reasonably well approximated by a lognormal distribution. The lognormal distribution is exhaustively characterized by two parameters: the geometric mean as location and the geometric standard deviation (GSD) as dispersion measures. The aim of our work is to suggest typical values of the GSD of indoor radon concentration over a territory. Regarding the physical source of the problem, the dispersion of indoor radon concentrations in a sample of dwellings depends on the variety of physical conditions, which control radon accumulation in a dwelling. The conditions, in turn, depend on a number of factors such as geogenic potential, variety of house construction and dwelling types and living habits. We present theoretical considerations and review the literature about the subject. Data of two particular surveys are analysed in more details with respect to dispersion.

The result of combined analysis of radon surveys in 48 countries shows that the GSD of indoor radon concentration in the sample increases with the average radon concentration, area of territory, heterogeneity of the sample, and shorter measurement duration. The typical world average GSD values are 2.1 and 2.4 for areas smaller than 200,000 km² and larger than 200,000 km² respectively. Dispersion of concentrations resulting from measurements longer than six months, GSD=2.1, is lower than the one of shorter term measurements, GSD=2.8. As shown for two particular surveys (Sverdlovsk oblast, Russia and Niška Banja town, Serbia) dispersion as quantified by the GSD is reduced if the sample is reduced by making it less heterogeneous. This is achieved by restricting to certain levels of control factors, such as "urban dwelling" or "rural dwellings", or to a smaller area. The amount of reduction of GSD is an indication of the importance of a control factor. The more significant a control factor, the higher is inter-group dispersion on the expense of intra-group dispersion. Reducing of heterogeneity by taking into account the geological factors and building characteristics together results in GSD decrease from 3.4 to 2.3-2.9 (Sverdlovsk oblast) and from 3.9 to 3.2 (Niška Banja). Assuming a GSD=2.7 for a certain area, the minimal required size of a sample for a radon survey to achieve an accuracy of 5% of the arithmetic mean over that area and 7% of the 90-th percentile, is 3000 dwellings.

IN-FIELD EVALUATION OF THE AGEING AND FADING EFFECTS IN NUCLEAR TRACK DETECTORS USED FOR RADON MEASUREMENTS

G. Venoso, M. Ampollini, S. Antignani, C. Carpentieri, F. Bochicchio

Istituto Superiore di Sanità (Italian National Institute of Health), Viale Regina Elena 299, 00161 Rome, Italy

E-mail: gennaro.venoso@iss.it

Measurements covering one-year period are often used and required by legislation to assess the average radon concentration within a house or workplace. This kind of long-term measurements – generally carried out with nuclear track detectors – can be affected by a sensitivity reduction due to ageing and fading of latent tracks during the exposure period.

In order to evaluate the ageing and fading effects in-field conditions, two different studies were conducted involving two different alpha track detectors: LR-115 films (type-II strippable, from Kodak-Dosirad) and CR-39 plastics (from Radosys Ltd.), largely used within diffusion chambers to measure radon concentration for periods up to one year.

The two studies were part of larger surveys, one carried out in dwellings (~160 rooms) and one in workplaces (~400 rooms of a research center). In these surveys, radon passive devices were generally exposed for two consecutive 6-month periods for each measurement location. In order to evaluate the ageing-fading effects, further devices were exposed in parallel for a single 12-month period in the same locations.

For each measurement site of this sample, a comparison between annual radon concentrations evaluated in two different ways was performed: one obtained as time-weighted average radon concentration between two different 6-month periods; the other one obtained from a single 12-month period measurement.

All device and detectors were manufactured, etched and track counted in the same way. In particular, track counting was made by a spark-counter and by a fully automated image analysis system, for LR-115 and CR-39 detectors, respectively.

STUDY ON RADON CONCENTRATION IN DRINKING WATER AND THEIR PHYSICOCHEMICAL PARAMETERS IN SOME DISTRICT OF KARNATAKA STATE, INDIA

<u>J. Sannappa^{1*}</u>, D.R. Rangaswamy¹, E. Srinivasa², M.C. Srilatha³, C. Ningappa^{4,} Nagabhushan S R⁵

¹Department of Studies and Research in Physics, Kuvempu University, Shankaraghatta, Shimoga, India

²Department of Physics, IDSG Government College, Chikmagalur, Karnataka, India ³Department of Physics, Govt. first Grade College, Malleshwaram, Bangalore, Karnataka, India ⁴Department of Physics, Vidya Vikas Institute of Engineering and Technology, Mysore, India ⁵Department of Physics, Govt. First grade college, Tiptur, India

E-mail: sannappaj2012@gmail.com

Water is an essential factor for most life on the planet, and as such the water quality of drinking water is an important parameter for a person's health. Radioactive elements such as radon (²²²Rn) and radium (²²⁶Ra) are found in water. The exposure of the population due to radiation from regular water consumption can be determined by measuring radioactivity in drinking water. Radon is a naturally occurring inert radioactive gas and is a decay product of ²²⁶Ra, itself having a half-life of 3.82 days. Radon concentration in water depends on the presence of uranium and thorium in the parent rocks, various grading of rock, type of crystal lattice, dilution by rainwater, temperature and type of aquifer rock.

Radon-enriched drinking water poses a potential health risk in two ways: first, transfer of radon from water to indoor air and its inhalation, and secondly, through ingestion. Inhalation of radon and its short-lived progeny, namely ²¹⁸Po and ²¹⁴Po for a long period leads to lung cancer [1, 2]. However, a very high level of radon in ingested drinking water can also leads to a significant risk of stomach cancer. Therefore in view of the above health hazards, monitoring of radon levels in water is necessary for radiation protection purpose and is an important aspect of public health studies as it describes the extent of population exposure to radiation as well as the influencing source water. In the present study radon (²²²Rn) concentration in the drinking water samples in some parts Ramanagara, Tumkur, Shimoga, Chitradurga and Hassan district of Karnataka state were measured by using Emanometry method (Bubbler method) and the physicochemical parameters were measured by using standard methods. The radon level was found to be higher in the area consisting of granite rocks. The majority of the drinking water samples have radon concentration higher than the maximum contamination level of 11.1 Bq L⁻¹ recommended by EPA. In addition to radon concentration, physicochemical parameters of water such as pH, Electrical conductivity, hardness, chloride, sulphate, fluoride, nitrate and TDS were also measured and no significant correlation noted between radon concentration and these parameters.

^[1] United Nations Scientific Committee on the Effects of Atomic Radiation: Sources and effects of ionizing radiation. UNSCEAR 2000 Report. United Nations Publication (2000).

^[2] Ramola R.C., Choubey V.M., Negi M.S., Prasad Y. and Prasad G: Radon occurrence in soil-gas and groundwater around an active landslide. *Radiat Meas* 43(2008), pp. 98–101.

INDOOR AND OUTDOOR RADON LEVELS IN AZERBAIJAN

Ch.S.Aliyev, A.A.Feyzullayev, R.J.Baghirli, F.F.Mahmudova

Institute of Geology and Geophysics of Azerbaijan National Academy of

Sciences (GGI of ANAS)

E-mail: radiometry@gia.ab.az

Indoor radon studies in Azerbaijan the first time have been carried out in 2010-2011 with the financial support of the Swiss National Science Foundation (SNSF). The studies were fulfilled jointly by the Radon Competence Centre (RCC) of the University of Applied Sciences and Arts of Southern Switzerland (SUPSI) and *GGI of ANAS*. About 2500 radon dosimeters were placed in different regions of the country, mainly in residential and in some cases in industrial buildings. Measured radon concentrations varied in a wide range: from almost radon free houses to 1109 Bq/m³, but about only 7% from total amount of measurements exceeds maximum permissible limits for Azerbaijan (200 Bq/m³). Based on obtained data Maps of distribution of volumetric activity and elevated indoor radon concentrations in Azerbaijan for the first time were created. These maps reflect mosaic character of distribution of radon and enhanced values of which confine to seismically active areas of intersection of an active West-Caspian fault with sub-latitudinal faults along Great and Lesser Caucasus and Talysh mountains.

Outdoor radon (in soil and in mineral/thermal waters) was the first time investigated in Azerbaijan in last year.

Radon content *in soil* measured within Great Caucasus is changed from trace to 647 Bq/m^3 (average 156 Bq/m³). On the whole radon content in soil is well agreed with indoor radon level indicated that the first plays main role in formation of radon environment in buildings.

Radon content *in soil over mud volcanoes* (on example Dashgil MV) is changed in limits from 28.3 Bq/m³ to 13200 Bq/m³ (average 3045 Bq/m³). Maximal values of radon are fixed at the foot of forming circular (semi- circular) anomalies.

Results of investigation of mineral and thermal springs within Lesser Caucasus and Talysh mountains allowed establishing the variation of radon values in a very wide range - from 0.4 to 93.3 Bq/l, typical for groundwater, and are substantially chanced in time. The radon level in Talysh area is higher (10.0 Bq/l in average) than in Lesser Caucasus (2.7 Bq/l). The dependence of the radon content from the gas composition of the water has been established: relatively low radon levels are characteristic for nitric, high levels - for carbonic and intermediate values-for methane waters. Radon in mineral waters doesn't pose hazard to human health during taking baths and using as a drinking water. Only in one spring in Talysh area radon level exceeds the maximum permissible concentration for the drinking water more than 1.5 times (according to set standards for neighboring Russia).

REMEDIAL TECHNIQUES FOR RADON MITIGATION IN A RADON PRONE AREA FROM ROMANIA

Constantin Cosma¹, Alexandra Cucos¹, Botond Papp¹ <u>Bety-Denissa Burghele¹</u>, Liviu Suciu², Gheorghe Banciu², Carlos Sainz³

¹ Environmental Radioactivity and Nuclear Dating Center, Cluj-Napoca, Romania ² ICPE – Bistrita SA, Bistrita, Romania ³Medical Physics Department, Cantambria University, Santander, Spain

E-mail: burghele.bety@ubbcluj.ro

Residential radon is the second pollutant after smoking, inducing lung cancer. In the prone radon area of Băița-Ștei Old Uranium Mine [1-3], in the frame of the IRART project (2010-2013), 21 houses have been selected for remediation against radon. The selection was performed from a batch of 303 houses (representing 58% of the total houses from Băita, Campani, Fînate and Nucet localities), following of two campaigns on indoor radon measurements. Analysis of the preliminary data identified the targeted houses having initial indoor radon values between 800 Bqm⁻³– 2500 Bqm⁻³.

The remediation techniques have been particularly selected for each house after detailed diagnostic measurements of indoor and outdoor radon, including subsoil, water supply and building materials, identifying the major radon source in each location. The different mitigation methods (e.g. pressurization, depressurization, wind fan extraction, anti-radon membranes and insulation) were firstly tested for a representative pilot-house. The efficiency of the remediation strategy was estimated in each case based on the remediation coefficient (R) through both continuous and integrated measurements.

The final results of the project showed that the applied mitigation techniques were appropriate for our purpose, leading to values of the coefficient of remediation/house in a range of 65.2 - 95.1%, with a medium value of 80.9%. Our results are comparable with the ones obtained in the RADPAR European Project (2009-2012), which involved 14 countries.

The medium radon concentration (992 Bqm⁻³) of the 21 targeted houses was reduced to a value of 160 Bqm⁻³. Based on the TF-TR model for the estimation of radon exposure risk, the project implementation will halve the lung cancer cases for the habitants of these houses.

Acknowledgements: The survey was supported by the Sectorial Operational Programme "Increase of Economic Competitiveness" co-financed by the European Regional Development Fund under the project IRART 586-12487, Contract No. 160/15.06.2010, also from PN II, RAMARO Project, Nr. 73/2012

Cosma C., Cucoş-Dinu A., Papp B., Begy R., Sainz C.: Soil and building material as main sources of indoor radon in Băița-Ștei radon prone area (Romania), Journal of Environmental Radioactivity 116(2013), pp.174–179

^[2] Moldovan M., Nita D.C., Cucos-Dinu A., Bica-Brisan N., Cosma C.: Radon concentration in drinking water and supplementary exposure in Baita-Stei mining area, Bihor county (Romania)., Radiation Protection Dosimetry 158(2014)4, pp.:447-52.

PLANNING REMEDIAL ACTIONS IN SITES WITH HIGH RADON CONCENTRATION

<u>Alejandro Martín Sánchez¹</u>, María José Nuevo Sánchez¹, María Pilar Rubio Montero²

¹ University of Extremadura/Department of Physics, Badajoz, Spain ² University of Extremadura/Department of Applied Physics, Mérida, Spain

E-mail: ams@unex.es

Remedial actions are totally necessary in environments where high radon concentrations have been detected. In an initial survey about measurements of indoor radon concentration in working places performed in the region of Extremadura (Spain) several places were detected as having high radon concentrations [1]. Generally, these sites were placed in zones where the natural background radiation is also high [2]. In this way, a deeper study is advisable on the affected zones, performing surveillance and taking remedial actions when necessary.

A project has been started proposing remedial actions. Principal proposed actuations include architectonics actuations, ventilation (when possible), or limiting the time of residence of the people working in the exposed areas (when no other actions can be performed). Several examples of these actions will be presented analyzing each case and the effects that the proposed actions have caused on the changes in the indoor radon concentrations of several places. Studied sites include caves, cellars, historical buildings, hotels or museums. To facilitate the implementation of existing rules and regulations, it is intended to design a protocol for places with high concentration of radon. This plan includes the study of seasonal variations, dose estimations, and the proposed remedial actions. The study has now being enlarged to include also dwellings.

^[1] Martín Sánchez A., de la Torre Pérez J., Ruano Sánchez A. B., Naranjo Correa, F. L.: Radon in workplaces in Extremadura (Spain); Journal of Environmental Radioactivity 107(2012), pp.86-91.

^[2] Suárez Mahou E., Fernández Amigot J. A., Baeza Espasa A., Moro Benito M. C., García Pomar D., Moreno del Pozo J., Lanaja del Busto J.M.: Proyecto Marna. Mapa de radiación gamma natural, C.S. N., Madrid (2000), pp.95-98.

RADON DOSE PROBLEMS AND SOLUTIONS FOR MITIGATION IN CASE OF SHOW CAVE OF TAPOLCA (HUNGARY) FOLLOWING THE RECOMMENDED REFERENCE LEVEL

János Somlai, Zoltán Sas, Anita, Csordás, Miklós Hegedűs, Tibor Kovács,

Institute of Radiochemistry and Radioecology, University of Pannonia, H-8200 Veszprém, Egyetem Street 10. Hungary

e-mail: ilozas@gmail.com

According to new 300 Bq/m3 reference level for radon recommended by IBSS (International Basic Safety Standards) the maximum allowable value becomes strict in non-radiation conditions (radiation workers). We had previously been surveying the changes of radon concentration in the tourist cave's air for 8 years, and had measured the radiation exposure of those working there for 11 years. The current reference level in Hungary is 1000 Bq/m3 for workplaces. It was found that the average radon concentration was 7430 Bq/m3, which greatly exceeds (~7.4 times) the actual reference level and the IBSS recommended (24.7 times) level as well. In addition to natural radon sources of the formation NORM bottom ash (Ra-226 concentration between 500-1300 Bq/kg) can be found in the cave which was used for landfilling. By the end of the year 2011 the filling at the bottom of the cave paths was changed as coal slag had previously been used for. Owing to the Bottom ash removal the annual average radon level was decreased significantly, it was found that the average radon level was 30-40 % lower than before the intervention. Personal dosimetry has being used for 11 years to estimate the dose of employees work in cave. The average number of workers was 12 per year and the average radiation exposure (with dose conversion factor of IBSS No. 115) was 10.6 mSv/year which resulted in a committed effective dose of 18.55 mSv/year calculated using the new recommendation (ICRP publication No. 65). Above 20 mSv/year committed effective dose was found in 6 cases with the IBSS No. 115 whilst applying the new dose conversion factor the actual radiation exposure exceeded the 20 mSv/year value in 44 cases where the average radiation exposure was 28.9 (20.4-53.0) mSv/year.

Keywords: Radon, Radiation workers, Tourist cave, International Basic Safety Standard (IBSS)

A NEW HOUSE BUILT ON THE URANIUM VEIN OUTCROP? NO PROBLEM IN THE CZECH REPUBLIC!

<u>Viktor Goliáš¹</u>, Gereltsetseg Tumurkhuu¹, Pavel Kohn¹, Ondřej Šálek², Jakub Plášil³, Radek Škoda⁴, Jan Soumar^{1,5}

¹ Charles University in Prague, Faculty of Science, Institute of Geochemistry, Mineralogy and Mineral Resources, Prague, Czech Republic

² Charles University in Prague, Faculty of Science, Institute of Hydrogeology, Engineering Geology and Applied Geophysics, Prague, Czech Republic

³Academy of Sciences, Institute of Physics, Prague, Czech Republic

⁴Masaryk University, Faculty of Science, Institute of Earth Sciences, Brno, Czech Republic ⁵National Museum, Department of Mineralogy and Petrology, Prague, Czech Republic

E-mail: wiki@natur.cuni.cz

A significant uranium mineralization at the outcrop of the quartz-uraninite vein hosted in exocontact of the variscan Tanvald granite [1] has been found at the new construction site in the municipality of Jablonec n. Nisou in time of extensive radiohydrogeochemical exploration for radioactive mineral waters in this geological unit realized in 2014–2015.

The ore vein outcrop, where the activity reached 2650 Bq/kg of ²²⁶Ra (field gamma spectrometry on surface), is located approximately 10 m above the new house. A quaternary solifluction flow with an increased radioactivity containing ore fragments creeps under the house. The massive aggregates of "gummite" - such as pseudomorphs after the primary uraninite (pitchblende) in quartz; the typical assemblage of uranyl supergene minerals uranophane and metatorbernite are common and resembles the association at the Medvědín uranium deposit [2].

The area was investigated in 1950s during the extensive exploration for uranium with negative results, but quality of the survey was later referred to be insufficient [3].

The main issue is the fact that geologists do not participate in the spatial planning in larger scale. Therefore, localities with a high potential geological risk may become construction sites. It is widely criticized by the geological community not only in the Czech Republic.

Mandatory radon risk survey is then just a mere caricature of a geological work, because most of the companies are not represented by geologists. In any case, toothless radon risk assessment has no power change anything, at this stage.

Problems described above have become a political case at the municipality of the Jablonec city in the meantime. But most of other neighboring parcels have already been sold for the constructions of new houses.

^[1] Černík T., Goliáš V. : Radioactivity of granitoids of the Krkonoše-Jizera Pluton: Statistical analysis of archival data. Geoscience Research Report in 2013 (2014), CGS Prague, pp.103-106 (in Czech)

 ^[2] Plášil J., Sejkora J., Čejka J., Škoda R., Goliáš V. : Supergene mineralization of the Medvědín uranium deposit. J Geosci 54(2009), pp.15-56.

^[3] Kadlčíková E. : The geological structure and perspectives for uranium exploration in the west-sudeten area. MS, DIAMO state enterprise archive. (1975) 199 pp (in Czech)

THE USE OF MULTIVARIATE ANALYSIS AND MODELING OF THE RADON VARIATION IN LABORATORY AND REAL ENVIRONMENT

Jelena Z. Filipović, Dimitrije M. Maletić, <u>Vladimir I. Udovičić</u>, Radomir M. Banjanac, Dejan R. Joković, Mihailo R. Savić, Nikola B. Veselinović

Institute of Physics Belgrade, University of Belgrade, Belgrade, Serbia

E-mail: udovicic@ipb.ac.rs

Multivariate classification and regression methods are used, as developed for data analysis in high-energy physics and implemented in the TMVA software package, to study connection of climate variables and variations of the indoor radon concentrations. Multivariate analysis (MVA) of the experimental data obtained on the radon concentration and several meteorological parameters shows considerable prediction power of the variations of indoor radon concentrations based on the knowledge of climate variables, only. The results obtained with MVA have led to the development of model which may estimate radon concentration based on meteorological variables. The test of multivariate methods, implemented in the TMVA software package, applied to the analysis of the radon concentration variations connection with climate variables in underground laboratory and real indoor environment, demonstrated the potential usefulness of these methods. It appears that the method can be used with sufficient accuracy (around 15%) for prediction of the radon concentrations. Finally, the online system for MVA prediction of radon concentrations in our Underground Laboratory and testing house is posted online.

The high estimated value of radon concentration would be committing an emergency alarm, upon which appropriate set of measure for radon reduction can be applied.

THE AUSTRIAN RADON RISK COMMUNICATION CONCEPT

Wolfgang Ringer¹, Angelika Kunte¹

¹ Austrian Agency for Health and Food Safety (AGES), National Radon Centre of Austria, Linz, Austria

E-mail: wolfgang.ringer@ages.at

After more than 20 years of dealing with the radon problem, the factors controlling exposure to radon and the methods to reduce radon in buildings are well known. Despite this, the effect of this knowledge in terms of reduction of the radon risk of the population is still very small. This is why in Austria and other countries radon risk communication has become a priority.

To assist in the development of an effective radon risk communication concept a comprehensive radon risk communication document was worked out. This document includes general aspects of radon risk communication, the identification of target groups, and the development of key messages. Furthermore, a comprehensive listing of possible methods and materials for radon risk communication is given. The document also deals with ways to integrate the radon issue in training and continued education of various target groups like building professionals and medical professionals. Finally, possible ways of cooperation with various relevant associations and unions are described.

Based on that concept, target groups and measures were prioritised leading to the selection of specific actions which are to be carried out in the next couple of years.

The presentation will describe the comprehensive radon risk communication concept, the criteria used for prioritisation, and the selected actions.

RADON PROGRAM OF THE CZECH REPUBLIC

E. Pravdová

State Office for Nuclear Safety/Regional Centre Hradec Králové, Hradec Králové, Czech Republic

E-mail: eva.pravdova@sujb.cz

The Radon Program of the Czech Republic $2010 - 2019 - \text{Action Plan}^{1}$ is based on the Governmental Decision No. 594/2009. It is coordinated by the State Office for Nuclear Safety and participated in by governmental, research, and professional institutions. The average indoor radon concentration in the Czech Republic is due to special geological conditions relatively high - of 119 Bq/m³. That is why protection against exposure to indoor radon is the social responsibility of the state and a professional challenge for specialists. We have some advantages, such as legislation^{2,3)}, long term experience, scientific and technological background – staff, methods, standards, and a realistic radiation protection point of view. The problem of exposure to indoor radon has been documented in our country for more than 20 years, legal regulation started in 1991. It seems that the public in the Czech Republic is open to accept new information about radon. But our experience related to the interest among the public is not so much optimistic.

The structure of the Action Plan is as follows:

- (1) Awareness strategy
- (2) Radon prevention strategy
- (3) Strategy of controlling existing exposure to radon
- (4) Expert scientific and technical support

The priority of the Radon Program is the awareness strategy. The main goal is to inform the public that there is an indoor radon risk that they can influence by their own behaviour and to motivate them to reduce the risk. Besides the main task - involvement and motivation of public, other factors such as economic conditions and the energy saving trends in the construction branch should be taken into consideration. Radon risk shall be taken into account first of all in situations when it can be effectively influenced, such as new house construction, reconstruction, and house purchase. To find the current level of knowledge and risk perception, possible behaviour, expectation etc. we implemented sociological examinations.

In spite of all the positive results protection against exposure to radon is in fact an everlasting task. Behaviour and interest of the public reflect the effectiveness of all the work.

^{[1].} Radon Program of the Czech Republic 2010 – 2019 – Action Plan; Government of the Czech Republic, Decision No. 594/2009, 2009.

^{[2].} Act No. 18/1997 Coll., (Atomic Act) as amended, on Peaceful Utilization of Nuclear Energy and Ionizing Radiation.

^{[3].} Decree of the State Office for Nuclear Safety No. 307/2002 Coll., on Radiation Protection, as amended.

III ERA WORKSHOP

A59

EU- BSS AND SUMMARY OF THE PARIS HERCA-ASN-NRPA RADON WORKSHOP

J.Mc Laughlin¹, J.L.Gutierrez Villanueva², B.Dehandschutter³, W.Ringer⁴

¹School of Physics, University College Dublin,Ireland ²RADON Group, Faculty of Medicine, University of Cantabria, Santander, Spain. ³Federal Agency for Nuclear Control, Brussels, Belgium ⁴National Radon Centre of Austria AGES, Linz, Austria

E-mail: james.mclaughlin@ucd.ie

Radon requirements are specified in the European Union Council Directive 2013/59/Euratom December 2013 laying down Basic Safety Standards BSS) of 5 (EU for protection against the dangers arising from exposure to ionizing radiation. In particular, Articles 74 and 103 requires EU Member States to establish reference levels and National Radon Action Plans in dwellings, buildings with public access and workplaces. In addition in Annex XVIII fourteen items to be taken into account in the establishment of action plans are described. These include the strategy for conducting surveys of indoor radon concentrations, the basis for the establishment of reference levels for dwellings and workplaces and the strategy for communication to increase public awareness and inform local decision makers, employers and An overview is given here of the radon requirements employees of the risks of radon. of the BSS and of these issues.

At the end of September 2014 under a joint initiative from ASN France and NRPA Norway, representatives from authorities in charge of Radiation Protection, Health, Labour and Housing and Landscaping in 20 European countries were brought together in Montrouge, Paris at a workshop on national radon action plans within the context of the EU BSS. ERA representatives were also present at this workshop and an account is given here by them of the main findings of the workshop: radon is a public health problem, there is a need for cooperation with all sectors involved on the radon issue to achieve success, action plans must be based on the existing awareness, recommendations to establish regulations, strategies for communication, experiences on mitigation and prevention. The workshop concluded that national action plans should not be static, but evaluated and updated regularly.

A60 III ERA WORKSHOP

A REVIEW OF RECENT NATIONAL RADON PLANS CONSIDERING INTERNATIONAL RECOMENDATIONS AND REGULATIONS

F. Bochicchio¹, K. Rovenska², J. Hulka²

 ¹ ISS-Istituto Superiore di Sanità (Italian National Institute of Health), Viale Regina Elena 299, 00161 Rome, Italy
 ² SÚRO-Státní ústav radiační ochrany (National Radiation Protection Institute), Bartoskova 28, 140 00 Prague, Czech Republic

E-mail: francesco.bochicchio@iss.it

After the results of epidemiological studies carried out in several countries on risk of lung cancer due to radon exposure, the 2005-2008 WHO International Radon Project has driven a revision of international recommendations and regulations on protection from radon exposure. These includes the WHO Handbook on Radon (2009), the Recommendatios of the Radiation Protections Institutes of Nordic Countries (2009), the ICRP Statement on radon (2009), the European Basic Safety Standards (2013), the International Basic Safety Standards (2014), and the ICRP recommendations on Radiological Protection against Radon Exposure (2014).

In these documents a national radon plan (NRP) is generally recommended or required, in order to better organize the complex set of activities needed to deal effectively with protection from radon exposure. Moreover, many detailed recommendations have been given on the elements to be considered in preparing NRP, taking into account the new regulations and the experience gained up to now. Therefore, several countries have recently set-up or updated their NRP and many other countries are preparing it or discussing about it.

In this paper a review of the recent NRPs will be reported, considering the implementation of the international recommendations and regulations, and highlighting the novelties respect to previous NRPs. Some issues (e.g. effectiveness evaluation) which could be useful for countries that have not prepared/updated their NRP yet will also be reviewed and discussed.

III ERA WORKSHOP A61

HARMONISATION PROJECT TO APPLY THE NEW EU-BSS

Quindos Poncela, L., Sainz C., Gutierrez-Villanueva J.L., Fuente I.

RADON Group, Faculty of Medicine, University of Cantabria, Avda Cardenal Herrera Oria s/n, 39011 Santander, Spain

E-mail: <u>quindosl@unican.es</u>

The new Basic Safety Standards (BSS) for protection against the dangers arising from exposure to ionising radiation were issued last December 2013. The subject matter of the proposed directive is to establish a Community framework for the basic safety standards for the protection of the health of the people. In particular, the Directive applies to the management of existing exposure situations, including the exposure of members of the public to indoor radon, the external exposure from building materials and cases of lasting exposure resulting from the after-effects of an emergency or a past activity. The Annex XVIII of the document summarizes the list of items to be covered in the national action plan to manage long-term risks from radon exposures.

The European Directive applies to all member states and the radon programs are in different stages of development depending on the country. In the case of Spain, the need for a Radon Program covering the requests from the new BSS includes the existence of laboratories with expertise on radon measurement. Therefore our group in collaboration with ENUSA S.A. (Spanish National Uranium Company) has created a laboratory on natural radiation (LNR) in the facilities of an old uranium mine in Saelices el Chico (Salamanca, Spain).

This laboratory is located in a site where the values of natural radioactivity allow testing instruments and detectors under typically variations of temperature, pressure and atmospheric pressure, which we can find in occupancy places (dwellings and working places). Such a place is located in an old uranium mine site and holds the first intercomparison exercise under field conditions in May 2011. The old uranium mine site was shut down in 2004. Since then, the restoration process has been taking place. During these activities, one of the buildings used for the treatment of uranium mineral was chosen to become a Laboratory of Natural Radiation (LNR) in order to be used for the calibration and testing of instruments and detectors for the measurement of natural radiation. The Radon Group in collaboration with ENUSA was in charge of the activities of adaptation of this building to the new situation. Radon concentrations and external gamma radiation are subjected to daily variations due to changes in environmental conditions. Thus, the laboratory of natural radiation is the perfect place for the performance of experiments devoted to the analysis of environmental radiactivity as well as a location for testing instruments specialized on the measurement of natural radiation.

A62 III ERA WORKSHOP

DIAGNOSTIC PROFILING AS A TOOL FOR MAXIMISING EFFICIENCY OF RADON MITIGATION SYSTEMS

Rebecca Coates and Martin Freeman

propertECO, UK

E-mail: rebecca.coates@properteco.co.uk / <a href="mailto:mai

When preparing a National Action Plan, it is vital that consideration is given to how elevated levels of indoor radon will be reduced once they have been identified. Annex XVIII of the EU BSS Directive states that the National Action Plan should include "Guidance on methods and tools for measurement and remedial measures". Diagnostic profiling of the building is one such method that can be used to aid in the design of a radon mitigation system and maximise the potential efficiency of such a system. This presentation will cover techniques including radon measurement grab sampling and pressure field extension testing, which can be used to identify the optimal location for a sub-slab suction point and highlight whether additional suction points are required.

III ERA WORKSHOP A63

CURRENT STATE OF PREPARATION FOR A NATIONAL RADON REGULATION IN SAXONY, GERMANY

Stephanie Hurst

Saxon State Ministry of Environment and Agriculture, Germany

E-mail: stephanie.hurst@smul.sachsen.de

In February 2018 the Euratom BSS regarding radon protection must be implemented in national law.

To be sure that all demands regarding radon measurements and radon protection can be fulfilled in Saxony preparations have already started. A radon protection strategy was developed and since is settled step for step. Core of the strategy is a comprehensive information activity. Beside that several measurement programs (public buildings, schools) provide for advanced knowledge about radon risks and buildings characteristics. These are basis for guidelines and other information material to be developed for house owners and institutions.

One problem accompanying these activities is e.g. that there is no funding planned for radon protection measures. The reason is that radon measures normally are not very costly. Enhanced Radon concentrations in many cases can be decreased with simple measures. As a result the bureaucratic expenses for funding would in most cases be higher than the costs for the measures.

But it is seen as a very important issue to publish sound information material for the measuring part as well as for the constructional part.

Another problem is that there are many open questions regarding radon at work places. Aim of many activities therefor currently is to inform the responsible clientele for all kind of working places according to the EU-BSS. The success of these activities is the basis to avoid subsequent costly control or other activities of the radiation protection authorities.

As a main support in the process the Saxon Radon Information Center will be contact point for concerned citizens.

All activities are taken with the aim to tie information about the problem in the minds of the public and on the background of the awareness that it will take many years to put the implemented regulations into effect. Thus the efforts of today hopefully will help to minimize work and expenses in the future.

A64 III ERA WORKSHOP

MILESTONES IN THE PREPARATION OF A NATIONAL RADON ACTION PLAN IN POLAND

Krzysztof Kozak, Jadwiga Mazur

Institute of Nuclear Physics PAN, Radzikowskiego 152, 31-342 Kraków, Poland

E-mail: Krzysztof.Kozak@ifj.edu.pl, Jadwiga.Mazur@ifj.edu.pl,

The new Basic Safety Standards (BSS) for protection against the dangers arising from exposure to ionising radiation were issued last December 2013 (2013/59/EURATOM). According to this document the member states are obliged to implement the new regulations concerning radon and natural radioactivity in their national law. One of the most important issues is the preparation of National Radon Action Plan which deals with the management of existing exposure to indoor radon.

In Poland there haven't been regulations on radon levels in dwellings and workplaces (except underground workplaces) that could protect the population from exposure to radon and its progeny. In order to fulfil the requirements of EU Directive in Poland, a special team has been appointed by the Ministry of the Environment. The mains task of this team is the development of the concept of EU Directive implementation to Polish legislation, the relevant report is expected till 30 November 2015. Within their activities six groups of experts were created who deal with the different fields covered by he EU Directive. Groups No. 2 and No.5 are appointed to prepare the Directive implementation regarding radon in dwellings and workplaces. The Laboratory of Radiometric Expertise IFJ PAN as representative of "The Radon Centre" Polish scientific network are invited to meetings of those groups as experts. The milestones to develop the national radon action plan are presented together with the indication of arising challenges and risk.

III ERA WORKSHOP A65

FIRST STEPS TOWARDS NATIONAL RADON ACTION PLAN IN SERBIA

<u>Vladimir Udovičić¹</u>, Dimitrije Maletić¹, Maja Eremić Savković², Gordana Pantelić³, Predrag Ujić³, Sofija Forkapić⁴, Nenad Stevanović⁵, Vladimir M. Marković⁵, Vesna Arsić⁶

¹Institute of Physics Belgrade, University of Belgrade, Belgrade, Serbia
 ²Serbian Radiation Protection and Nuclear Safety Agency, Belgrade, Serbia
 ³Vinča Institute of Nuclear Sciences, University of Belgrade, Belgrade, Serbia
 ⁴Department of Physics, Faculty of Science, University of Novi Sad, Novi Sad, Serbia
 ⁵Faculty of Science, University of Kragujevac, Kragujevac, Serbia
 ⁶Serbian Institute of Occupational Health "Dr Dragomir Karajović", Belgrade, Serbia

E-mail: udovicic@ipb.ac.rs

Radon problem has a special attention in many countries in the world and the most of them have established national radon programmes. The radon issues in Serbia have not been approached in a systematic and organized way. Currently, there are many research groups and institutions working in radon field and it is a good basis to integrate all these activities into a comprehensive national program to define the strategic objectives and action plan for the next few years. Also, the accession of Serbia to the EU needs to harmonize regulative in the field of radiation protection and this will be one of the tasks we have to perform, and the radon is an important part of that process. In that sense, the group of radon professionals organized Radon Forum, in the May 2014 and made a decision to start work on radon action plan (RAP) in Serbia. The responsibility for the establishment and implementation of RAP is on national regulatory body: Serbian Radiation Protection and Nuclear Safety Agency (SRPNA). We started with internet radon forum (www.cosmic.ipb.ac.rs/radon forum) which provides an opportunity for radon professionals in Serbia to meet and discuss radon activities and plans. Also, SRPNA formed a "radon working group" that will manage RAP in Serbia. Short-term plans (to the end of 2015) include:

- Develop or adapt the measurement protocol and survey design for long-term measurements.

- Carry out initial representative national indoor radon survey for this purpose.

- Develop communication strategy (first basic information leaflet on radon to accompany the measurement explaining the purpose of the measurement, internet site, public relation ...).

In this report, a brief history of radon research, present status and plans for the future activity on radon issues in Serbia are presented. Regarding the long-term plans, the establishment and implementation of an effective RAP is aimed at protecting the public against indoor radon exposures requires input from many national agencies and other stakeholders. These include the national, regional and local organizations responsible for public health and radiation protection. At the end of projected timetable for action plan, the final result must lead to an established national radon programme in Serbia with the primary strategic goal to reduce the overall population risk and the individual risk for people living with high radon concentrations.